NOTICE!!

These documents have been scanned! Do not place un-scanned documents beneath this notice! Do not remove this notice from this file!

GPO Jacket No. 560-102 Print Order 61540 Rise Business Services, LLC Job=AZ15 5/16/2019



Box Number= AZ15055



Claim Begin-End: AMC411030-AMC411038

1 Initial Receipt



United States Department of the Interior Bureau of Land Management

LANDS/RECREATION & PLANNING ONE N CENTRAL AVE

> PHOENIX, AZ 85004 -2203 Phone: 602-417-9200

No:

2437276

Transaction #: 2512932

Date of Transaction: 09/23/2011

ENTERED INTO COMPUTER

SEP 2 8 2011 C

Receipt

CUSTOMER:

LIBERTY STAR URANIUM & METALS CORP

5610 E SUTLER LN

TUCSON,AZ 85712-5237 US

LINE #	QTY	DESCRIPTION	REMARKS	UNIT PRICE	TOTAL
1	9.00	LOCATABLE MINERALS / MINING CLAIMS- NEW,UNADJUD, ONE OR MORE AUTH NOS / NEW MINING CLAIM PROCESSING FEE \$15 CASES: AMC411030/\$15.00, AMC411031/\$15.00, AMC411032/\$15.00, AMC411033/\$15.00, AMC411034/ \$15.00, AMC411035/\$15.00, AMC411036/\$15.00, AMC411037/\$15.00, AMC411038/\$15.00		- n/a -	135.00
2	9.00	LOCATABLE MINERALS / MINING CLAIMS- NEW,UNADJUD, ONE OR MORE AUTH NOS / NEW MINING CLAIM LOCATION FEE \$34 CASES: AMC411030/\$34.00, AMC411031/\$34.00, AMC411032/\$34.00, AMC411033/\$34.00, AMC411034/ \$34.00, AMC411035/\$34.00, AMC411036/\$34.00, AMC411037/\$34.00, AMC411038/\$34.00		- n/a -	306.00
3	9.00	LOCATABLE MINERALS / MINING CLAIMS- NEW,UNADJUD, ONE OR MORE AUTH NOS / NEW MINING CLAIM MAINT FEE \$140 CASES: AMC411030/\$140.00, AMC411031/\$140.00, AMC411032/\$140.00, AMC411033/\$140.00, AMC411034/ \$140.00, AMC411035/\$140.00, AMC411036/\$140.00, AMC411037/\$140.00, AMC411038/\$140.00		- n/a -	1260.00
			TOTA	L: \$1	1,701.00

		PAYMENT INFORMATION		
1	AMOUNT:	1701.00	POSTMARKED:	09/21/2011
	TYPE:	CHECK	RECEIVED:	09/23/2011
	CHECK NO:	1577		
9	NAME:	LIBERTY STAR URANIUM & METALS PO BOX 32909 TUCSON AZ 85751 US	CORP	

_			-	
D	L'A	1 1	D	KS
1	T.11	\vee	11/	1

This receipt was generated by the automated BLM Collections and Billing System and is a paper representation of a portion of the official electronic record contained therein.

NOTICE!!

These documents have been scanned! Do not place un-scanned documents beneath this notice! Do not remove this notice from this file!

GPO Jacket No. 560-102 Print Order 61540 Rise Business Services, LLC Job=AZ15 5/16/2019



Box Number= AZ15055



Claim Begin-End: AMC411030-AMC411038

2 Correspondence



April 24, 2012

3833 (9310) RE AMC411030

CERTIFIED MAIL - RETURN RECEIPT REQUESTED No. 7011 2970 0001 8020 5911

NOTICE

Liberty Star Uranium & Metals Corp

5610 E. Sutler Ln.

Tucson, AZ 85712-5237

This Notice Affects the Claims

Shown in the Block Below.

AMC411032 - AMC411036 TS 170 - TS 174

No Rights Acquired on Portions of Lode Claim(s)

Pursuant to Title 43 Code of Federal Regulations 3832.1, this office received your notice(s) of location for recordation of mining claims.

However, portions of the lode mining claim(s) listed above appear to lie within lands that are not open to location for the following reason:

The claims are partially located on land that is not open to location. The surface was patented but the U.S. reserved the mineral estate. However, the minerals are segregated and not open to mining.

Therefore, although the claim(s) has/have been recorded, you have acquired no rights on any portion of the subject mining claim(s) that lie within these lands. Enclosed for reference is a copy of the Master Title Plat.

SENDER: COMPLETE THIS SECTION	COMPLETE THIS SECTION ON DELPERY
 Complete items 1, 2, and 3. Also complete item 4 if Restricted Delivery is desired. Print your name and address on the reverse so that we can return the card to you. Attach this card to the back of the mailpiece, or on the front if space permits. 	A. Signature Agent Addressee B. Received by (Printed Name) C. Date of Delivery D. Is delivery address different from item 12 Yes
1. Article Addressed to:	D. Is delivery address different from item 1? ^ℓ ☐ Yes If YES, enter delivery address below: ☐ No
Liberty Star Uranium & Metals Corp 5610 E. Sutler Ln. Tucson, AZ 85712-5237	
9310 RE AMC411030	3. Service Type
	☐ Certified Mail ☐ Express Mail ☐ Registered ☐ Return Receipt for Merchandise ☐ C.O.D.
	4. Restricted Delivery? (Extra Fee)
2. Article Number (Transfer from service label)	0 0001 8020 5911
PS Form 3811, February 2004 Domestic Ret	urn Receipt 102595-02-M-1540

UNITED STATES POSTAL SERVICE

First-Class Mail Postage & Fees Paid USPS Permit No. G-10...

Sender: Please print your name, address, and ZIP+4 in this box • N 1

If additional information is required, please contact Rod Ebert at 602-417-9397. Please include your AMC serial number(s) on all correspondence.

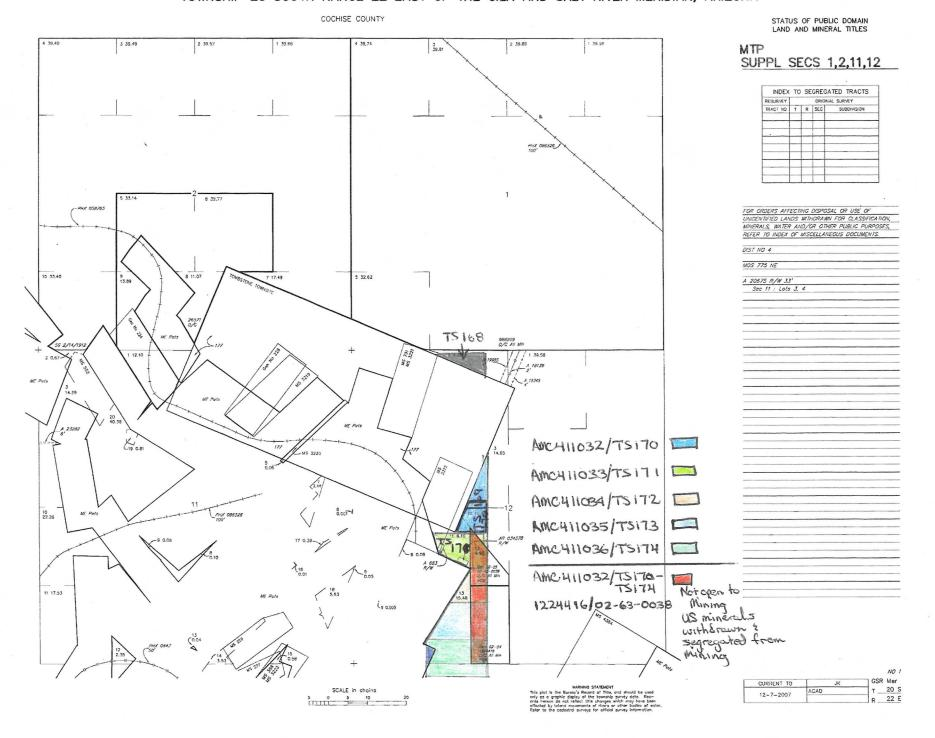
/s/ Rebecca Heick

Rebecca Heick Group Administrator Lands and Minerals

Enclosures

REbert:lm:042412

TOWNSHIP 20 SOUTH RANGE 22 EAST OF THE GILA AND SALT RIVER MERIDIAN, ARIZONA



April 24, 2012

3833 (9310) RE AMC411030

CERTIFIED MAIL - RETURN RECEIPT REQUESTED No. 7011 2970 0001 8020 5911

NOTICE

Liberty Star Uranium & Metals Corp

5610 E. Sutler Ln.

This Notice Affects the Claims Shown in the Block Below.

Tucson, AZ 85712-5237

:

AMC411036 - AMC411038 TS 170 - TS 174

No Rights Acquired on Portions of Lode Claim(s)

Pursuant to Title 43 Code of Federal Regulations 3832.1, this office received your notice(s) of location for recordation of mining claims.

However, portions of the lode mining claim(s) listed above appear to lie within lands that are not open to location for the following reason:

The claims are partially located on land that is patented and therefore not open to location. The Federal Government does not administer the surface or subsurface estate.

Therefore, although the claim(s) has/have been recorded, you have acquired no rights on any portion of the subject mining claim(s) that lie within these lands. Enclosed for reference is a copy of the Master Title Plat.

If additional information is required, please contact Rod Ebert at 602-417-9397. Please include your AMC serial number(s) on all correspondence.

/s/ Rebecca Heick

Rebecca Heick Group Administrator Lands and Minerals

Enclosures

REbert:lm:042412

TOWNSHIP 20 SOUTH RANGE 22 EAST OF THE GILA AND SALT RIVER MERIDIAN, ARIZONA



monts to mine

NOTICE!!

These documents have been scanned! Do not place un-scanned documents beneath this notice! Do not remove this notice from this file!

GPO Jacket No. 560-102 Print Order 61540 Rise Business Services, LLC Job=AZ15 5/16/2019



Box Number= AZ15055



Claim Begin-End: AMC411030-AMC411038

3 Transfers



NO DOCUMENTS FOUND

NO DOCUMENTS FOUND

NOTICE!!

These documents have been scanned! Do not place un-scanned documents beneath this notice! Do not remove this notice from this file!

GPO Jacket No. 560-102 Print Order 61540 Rise Business Services, LLC Job=AZ15 5/16/2019



Box Number= AZ15055



Claim Begin-End: AMC411030-AMC411038

4 Miscellaneous







September 20, 2011

Bureau of Land Management Arizona State Office One North Central Ave Suite 800 Phoenix, AZ 85004-4427

Dear Bureau of Land Management,

Please find our fees for location of lode mining claims for Walnut Creek in the amount of \$1701.00 which is \$189.00 per 9 claims; TS-168; TS-169; TS-170; TS-171; TS-172; TS-173; TS-174; TS-175; TS-176.

Very Truly Yours,

James A. Briscoe

Chairman of the Board & CEO

Liberty Star Uranium & Metals Corp.



NOTICE!!

These documents have been scanned! Do not place un-scanned documents beneath this notice! Do not remove this notice from this file!

GPO Jacket No. 560-102 Print Order 61540 Rise Business Services, LLC Job=AZ15 5/16/2019



Box Number= AZ15055



Claim Begin-End: AMC411030-AMC411038

5 Annual Filings



DEPARTMENT OF THE INTERIOR BUREAU OF LAND MANAGEMENT MINING CLAIMS

Run Date/Time: 8/27/2019 MC Maintenance Fees Paid Through the BLM Pay Portal (by Date Paid)

Page 145 Of 216

CBS Receipt: 4540561

Agency Tracking ID: 1566500277

Assessment Year: 2020 Paid On: 8/22/2019 Printed For Lead File # AMC411030

Number of BLM Serial Nr: 66 Total Amount Paid: \$10,890.00

Claim Name	BLM Serial No	Lead File No	Amount Paid
TS 168	AMC411030	AMC411030	\$165.00
TS 169	AMC411031	AMC411030	\$165.00
TS 170	AMC411032	AMC411030	\$165.00
TS 171	AMC411033	AMC411030	\$165.00
TS 172	AMC411034	AMC411030	\$165.00
TS 173	AMC411035	AMC411030	\$165.00
TS 174	AMC411036	AMC411030	\$165.00
TS 175	AMC411037	AMC411030	\$165.00
TS 176	AMC411038	AMC411030	\$165.00
HM 87	AMC411039	AMC411039	\$165.00
HM 88	AMC411040	AMC411039	\$165.00
HM 89	AMC411041	AMC411039	\$165.00
HM 90	AMC411042	AMC411039	\$165.00
HM 91	AMC411043	AMC411039	\$165.00
HM 92	AMC411044	AMC411039	\$165.00
HM 93	AMC411045	AMC411039	\$165.00
HM 94	AMC411046	AMC411039	\$165.00
HM 95	AMC411047	AMC411039	\$165.00
HM 96	AMC411048	AMC411039	\$165.00
HM 97	AMC411049	AMC411039	\$165.00
HM 98	AMC411050	AMC411039	\$165.00
HM 99	AMC411051	AMC411039	\$165.00
HM 100	AMC411052	AMC411039	\$165.00
HM 101	AMC411053	AMC411039	\$165.00

DEPARTMENT OF THE INTERIOR BUREAU OF LAND MANAGEMENT MINING CLAIMS

Run Date/Time: 8/27/2019 MC Maintenance Fees Paid Through the BLM Pay Portal (by Date Paid)

Page 146 Of 216

HM 102	AMC411054	AMC411039	\$165.00
HM 103	AMC411055	AMC411039	\$165.00
HM 104	AMC411056	AMC411039	\$165.00
HM 105	AMC411057	AMC411039	\$165.00
HM 106	AMC411058	AMC411039	\$165.00
HM 107	AMC411059	AMC411039	\$165.00
HM 108	AMC411060	AMC411039	\$165.00
HM 109	AMC411061	AMC411039	\$165.00
HM 110	AMC411062	AMC411039	\$165.00
HM 111	AMC411063	AMC411039	\$165.00
HM 112	AMC411064	AMC411039	\$165.00
HM 113	AMC411065	AMC411039	\$165.00
HM 114	AMC411066	AMC411039	\$165.00
HM 115	AMC411067	AMC411039	\$165.00
HM 116	AMC411068	AMC411039	\$165.00
HM 117	AMC411069	AMC411039	\$165.00
HM 118	AMC411070	AMC411039	\$165.00
HM 119	AMC411071	AMC411039	\$165.00
HM 120	AMC411072	AMC411039	\$165.00
HM 121	AMC411073	AMC411039	\$165.00
HM 122	AMC411074	AMC411039	\$165.00
HM 123	AMC411075	AMC411039	\$165.00
HM 124	AMC411076	AMC411039	\$165.00
HM 125	AMC411077	AMC411039	\$165.00
HM 126	AMC411078	AMC411039	\$165.00
HM 127	AMC411079	AMC411039	\$165.00
HM 128	AMC411080	AMC411039	\$165.00
HM 129	AMC411081	AMC411039	\$165.00
HM 130	AMC411082	AMC411039	\$165.00
HM 131	AMC411083	AMC411039	\$165.00
HM 132	AMC411084	AMC411039	\$165.00
HM 133	AMC411085	AMC411039	\$165.00
HM 134	AMC411086	AMC411039	\$165.00
HM 135	AMC411087	AMC411039	\$165.00
HM 136	AMC411088	AMC411039	\$165.00

DEPARTMENT OF THE INTERIOR BUREAU OF LAND MANAGEMENT MINING CLAIMS

Run Date/Time: 8/27/2019

MC Maintenance Fees Paid Through the BLM Pay Portal

Page 147 Of 216

(by Date Paid)

HM 137	AMC411089	AMC411039	\$165.00
HM 138	AMC411090	AMC411039	\$165.00
HM 139	AMC411091	AMC411039	\$165.00
HM 140	AMC411092	AMC411039	\$165.00
HM 141	AMC411093	AMC411039	\$165.00
HM 142	AMC411094	AMC411039	\$165.00
HM 143	AMC411095	AMC411039	\$165.00

United States Department of the Interior Bureau of Land Management

BUSINESS & SUPPORT SVCS DIV ONE N CENTRAL AVE SUITE 800 PHOENIX, AZ 85004 -4427

Phone: 602-417-9200

Receipt

No:

4540561

Transaction #: 4661513

Date of Transaction: 08/22/2019

CUSTOMER:

PATRICIA MADARIS LIBERTY STAR URANIUM METALS CORP.

NOT APPLICABLE DENVER,CO 80225 US

LINE #	QTY	DESCRIPTION	REMARKS	UNIT PRICE	TOTAL
1	1.00	LOCATABLE MINERALS / MINING CLAIMS- NOT NEW-UNADJUD,ONE AUTH NO. ONLY / MINING CLAIM MONEY RECEIVED CASES: AMC411030/\$10890.00		- n/a -	10890.00
			ТОТ	AL: \$1	0.890.00

10		PAYMENT INFORM	MATION	
1	AMOUNT:	10890.00	POSTMARKED:	N/A
	TYPE:	EFT	RECEIVED:	08/22/2019
		PATRICIA MADARIS LII CORP. NOT APPLICABLE DENVER CO 80225 US	BERTY STAR URANIUM M	ETALS

REMARKS

This receipt was generated by the automated BLM Collections and Billing System and is a paper representation of a portion of the official electronic record contained therein.



PHOENIX. ARIZONA

August 29, 2018

United States Department of the Interior **Bureau of Land Management** Arizona State Office One North Central Avenue Phoenix, Arizona 85004·2203

Re: Filing- 2019 Certificate of Payment for Rental & Maintenance Fees

Dear BLM Official,

Please find the enclosed the Certificate of Payment for Rental and Maintenance Fees covering fifty seven (57) HM and nine (9) TS unpatented lode mining claims located in Cochise County, AZ. We understand the 2018-2019 maintenance fee is \$155 per claim, this making a total of ten thousand two hundred thirty dollars (\$10,230). A company check in this amount is attached.

Thank you for your time and attention to our request.

Very truly yours,

Jarhes A. Briscoe

CEO

Liberty Star Uranium & Metals Corp.

520-907-9492

JBriscoe@LibertyStarUranium.com

OPRRECTED 4256048

MAINTENANCE FEE PAYMENT Claimant Name: Liberty Star Uranium & Metals Corp. Address: 5610 E. Sutler Lane City: Tucson State: AZ Zip: 85712 Telephone: (520) 907-9492 E-mail address: jbriscoe@libertystaruranium.com Signature:	BLM Date Stamp	PHOENIX. ARIZONA	RECEIVED BLM AZ STATE OFFICE 2018 AUG 31 A II: 11
Check here if this is a change of address.			

LINE NO.	AMC NUMBER	CLAIM/SITE NAME	COUNTY RECORDER DATA (If available)	TWP	RNG	SEC
1		Please See Attached				
2						
3					1	
4						
5				-		
6						
7						
8						
9			*			
10						

List additional claims on Form MCF114.

Bureau of Land Management Arizona State Office www.blm.gov/az/ No. of Claims*:_____ x \$155 =_____

Check No: _____ Init. ____

Receipt No.: ____

For BLM Use Only

* \$155 per lode mining claim, mill site, or tunnel site; and \$155 for each 20 acres or portion thereof for each placer mining claim.

Form: MCF112 Revised July 2014

DEPARTMENT OF THE INTERIOR BUREAU OF LAND MANAGEMENT Mining Claims

Zip:

85712-5237

CUSTOMER INFORMATION

ΑZ

Admin State:

Geo State:

Claimant:

AZ
AZ
LIBERTY STAR URANIUM & METALS
5610 E SUTLER LN
TUCSON State:
2264607

Address:

City: Customer ID:

Number of ACTIVE

Cases:

Required MF:	\$10,230.00				
Serial Number	Lead Serial Number	Claim Name	Required MF	Case Type	
AMC411030	AMC411030	TS 168	\$155.00		Dispostion
AMC411031	AMC411030	TS 169	\$155.00		ACTIVE
AMC411032	AMC411030	TS 170	\$155.00		ACTIVE
AMC411033	AMC411030	TS 171	\$155.00		ACTIVE
AMC411034	AMC411030	TS 172			ACTIVE
AMC411035	AMC411030	TS 173	\$155.00		ACTIVE
AMC411036	AMC411030	TS 174	\$155.00	LODE	ACTIVE
AMC411037	AMC411030	TS 175	\$155.00		ACTIVE
AMC411038	AMC411030	TS 176		LODE	ACTIVE
MC411039	AMC411039	HM 87		LODE	ACTIVE
MC411040	AMC411039	HM 88	\$155.00		ACTIVE
MC411041	AMC411039	HM 89	\$155.00	LODE	ACTIVE
MC411042	AMC411039			LODE	ACTIVE
MC411043	AMC411039	HM 90	\$155.00	LODE	ACTIVE
MC411044	AMC411039	HM 91	\$155.00	LODE	ACTIVE
MC411045	AMC411039	HM 92	\$155.00	LODE	ACTIVE
MC411046	AMC411039 AMC411039	HM 93	\$155.00	LODE	ACTIVE
MC411047		HM 94	\$155.00	LODE	ACTIVE
MC411048	AMC411039	HM 95	\$155.00	LODE	ACTIVE
MC411049	AMC411039	HM 96	\$155.00	LODE	ACTIVE
MC411049	AMC411039	HM 97	\$155.00 [ODE	ACTIVE
MC411050 MC411051	AMC411039	HM 98	\$155.00 L	ODE	ACTIVE
	AMC411039	HM 99		ODE	ACTIVE
MC411052	AMC411039	HM 100	\$155.00 L	ODE	ACTIVE
MC411053	AMC411039	HM 101	\$155.00 L		ACTIVE
MC411054	AMC411039	HM 102	\$155.00 L		ACTIVE

NO WARRANTY IS MADE BY BLM FOR USE OF THE DATA FOR PURPOSES NOT INTENDED BY BLM

BLM AZ STATE OFFICE

7018 AUG 31 A II: 11

PHOENIX. ARIZONA

Date and Time Run: 8/29/2018 1:32:10 PM

7

DEPARTMENT OF THE INTERIOR BUREAU OF LAND MANAGEMENT Mining Claims

Serial Number	Lead Serial Number	Claim Name		Case Type	Dispostion
AMC411055	AMC411039	HM 103	\$155.00		ACTIVE
AMC411056	AMC411039	HM 104	\$155.00		ACTIVE
AMC411057	AMC411039	HM 105	\$155.00		ACTIVE
AMC411058	AMC411039	HM 106	\$155.00		ACTIVE
AMC411059	AMC411039	HM 107	\$155.00		ACTIVE
AMC411060	AMC411039	HM 108	\$155.00		ACTIVE
AMC411061	AMC411039	HM 109	\$155.00		ACTIVE
AMC411062	AMC411039	HM 110	\$155.00		ACTIVE
AMC411063	AMC411039	HM 111	\$155.00		ACTIVE
AMC411064	AMC411039	HM 112	\$155.00		ACTIVE
AMC411065	AMC411039	HM 113	\$155.00		ACTIVE
AMC411066	AMC411039	HM 114	\$155.00		ACTIVE
AMC411067	AMC411039	HM 115	\$155.00		ACTIVE
AMC411068	AMC411039	HM 116	\$155.00	LODE	ACTIVE
AMC411069	AMC411039	HM 117	\$155.00		ACTIVE
AMC411070	AMC411039	HM 118	\$155.00	LODE	ACTIVE
AMC411071	AMC411039	HM 119	\$155.00		ACTIVE
AMC411071	AMC411039	HM 120	\$155.00		ACTIVE
AMC411073	AMC411039	HM 121	\$155.00		ACTIVE
AMC411074	AMC411039	HM 122	\$155.00		ACTIVE
AMC411075	AMC411039	HM 123	\$155.00		ACTIVE
AMC411076	AMC411039	HM 124	\$155.00		ACTIVE
AMC411077	AMC411039	HM 125	\$155.00		ACTIVE
AMC411077	AMC411039	HM 126	\$155.00		ACTIVE
AMC411079	AMC411039	HM 127	\$155.00		ACTIVE
AMC411080	AMC411039	HM 128	\$155.00		ACTIVE
AMC411081	AMC411039	HM 129	\$155,00		ACTIVE
AMC411081	AMC411039	HM 130	\$155.00		ACTIVE
AMC411083	AMC411039	HM 131		LODE	ACTIVE
AMC411084	AMC411039	HM 132		LODE	ACTIVE
AMC411085	AMC411039	HM 133		LODE	ACTIVE
AMC411086	AMC411039	HM 134		LODE	ACTIVE
AMC411087	AMC411039	HM 135		LODE	ACTIVE
AMC411088	AMC411039	HM 136	\$155.00		ACTIVE
AMC411089	AMC411039	HM 137	\$155.00	LODE	ACTIVE
AMC411090	AMC411039	HM 138	\$155.00		ACTIVE
AMC411091	AMC411039	HM 139	\$155.00	LODE	ACTIVE

NO WARRANTY IS MADE BY BLM FOR USE OF THE DATA FOR PURPOSES NOT INTENDED BY BLM

DEPARTMENT OF THE INTERIOR BUREAU OF LAND MANAGEMENT Mining Claims

0-1-111			ivii ii i	y Claims	
Serial Number	Lead Serial Number	Claim Name	Required MF	Cone Tues	1
AMC411092	AMC411039	HM 140		Case Type	Dispostion
AMC411093		FIN 140	\$155.00	LODE	ACTIVE
AIVIC411093	AMC411039	HM 141	\$155.00	LODE	AOTH (E
AMC411094	AMC411039	HM 142			ACTIVE
AMC411095			\$155.00	LODE	ACTIVE
ANIC411095	AMC411039	HM 143	\$155.00	LODE	ACTIVE
			7,00.00	LODE	ACTIVE

BLM AZ STATE OFFICE

2018 AUG 31 A II: 11

PHOENIX. ARIZONA

NO WARRANTY IS MADE BY BLM FOR USE OF THE DATA FOR PURPOSES NOT INTENDED BY BLM JABA (US) Inc.

5610 E. Sutler lane Tucson, AZ 85712 (520) 907-9492

U.S. Department of the Interior Bureau of Land Management Arizona State Office One North Central Avenue Phoenix, Arizona 85004-4427 BLM AZ STATE OFFICE

RE: 2019 Payment for Maintenance Fee towards TS Claim Group

Dear BLM Official,

Please find enclosed the Certificate of Payment for Rental and Maintenance Fees covering (29) TS unpatented lode mining claims located in Cochise County, AZ. We understand the 2018-2019 rental fee is (\$155) per claim site, this making a total of four thousand four hundred ninety five dollars (\$4,495). A company check in this amount is attached.

Thank you for your time and attention to our request.

Yours Very Truly,

James A. Briscoe, President JABA (US) Inc.

MAINTE	NANCE FEE PAY	MENT				*	2
Address: City: Tu Telephor E-mail ac Signatur	ne: <u>(520) 907-94</u> ddress: <u>jbriscoe</u> e: <u></u>	cane ate: AZ Zip: 85712 92 @libertystaruranium.com		BLM Date Stamp	PHOENIX. ARIZONA	<u>w</u>	RECEIVED BLM AZ STATE OFFICE
LINE NO.	AMC NUMBER	CLAIM/SITE NAME	COUNTY RE	ECORDER illable)	TWP	RNG	SEC
1		Please See Attached					
2							
3							
4							
5							
6							
7							
8							1
9							
10							
	List additional claims on Form MCF114. Bureau of Land Management		Check No: Receipt No.	ns*:Ir :Ir	nit		
	s State Office	J	For BLM Use	e Only			

* \$155 per lode mining claim, mill site, or tunnel site; and \$155 for each 20 acres or portion thereof for each placer mining claim.

www.blm.gov/az/

Form: MCF112 Revised July 2014

DEPARTMENT OF THE INTERIOR BUREAU OF LAND MANAGEMENT Mining Claims

Zip:

85712-5237

ACTIVE

CUSTOMER INFORMATION

ΑZ

Admin State:

Geo State:

Claimant:

Address: City: Customer ID: AZ AZ JABA US INC 5610 E SUTLER LN

State:

TUCSON

35766

Number of ACTIVE

Cases:

Serial Number	Lead Serial Number	Claim Name	Required MF	Case Type	
AMC141838	AMC141709	TS #129	\$155.00		Dispostion
AMC141839	AMC141709	TS #130	\$155.00		ACTIVE
AMC141840	AMC141709	TS #131	\$155.00		ACTIVE
AMC141841	AMC141709	TS #132			ACTIVE
AMC141842	AMC141709	TS #133	\$155.00 \$155.00		ACTIVE
AMC141843	AMC141709	TS #134			ACTIVE
AMC141844	AMC141709	TS #135	\$155.00		ACTIVE
AMC141845	AMC141709	TS #136	\$155.00		ACTIVE
AMC141846	AMC141709	TS #137	\$155.00		ACTIVE
AMC141847	AMC141709	TS #138	\$155.00		ACTIVE
AMC141848	AMC141709	TS #139	\$155.00		ACTIVE
AMC141849	AMC141709	TS #140	\$155.00		ACTIVE
AMC141850	AMC141709	TS #141	\$155.00		ACTIVE
AMC141851	AMC141709	TS #142	\$155.00		ACTIVE
AMC141852	AMC141709	TS #143	\$155.00		ACTIVE
MC141853	AMC141709	TS #144	\$155.00		ACTIVE
MC141854	AMC141709	TS #145		LODE	ACTIVE
AMC141855	AMC141709	TS #146		LODE	ACTIVE
AMC141856	AMC141709	TS #147	\$155.00		ACTIVE
MC141857	AMC141709	TS #147		LODE	ACTIVE
MC141858	AMC141709	TS #149	\$155.00		ACTIVE
MC141859	AMC141709		\$155.00		ACTIVE
MC141860	AMC141709	TS #150		LODE	ACTIVE
MC141861	AMC141709	TS #151		LODE	ACTIVE
MC141872	AMC141709	TS #152	\$155.00 L		ACTIVE
	AWIC 141709	TS #163	\$155.00 L	ODE	ACTIVE

NO WARRANTY IS MADE BY BLM FOR USE OF THE DATA FOR PURPOSES NOT INTENDED BY BLM

\$155.00 LODE

BLM AZ STATE OFFICE

2018 AUG 31 A II: 12

PHOENIX. ARIZONA

Date and Time Run: 8/29/2018 1:38:34 PM

DEPARTMENT OF THE INTERIOR BUREAU OF LAND MANAGEMENT Mining Claims

						T-:
	A 1 1 1 1 1 1 1 1 1 1 1 1 1 1 1 1 1 1 1	Lead Serial Number	Claim Name	Required MF	Case Type	Dispostion
	Serial Number	Lead Seliai Mullipei	-	\$155.00	LODE	ACTIVE
	AMC141873	AMC141709	TS #164	\$135.00	LODE	
i i			TS #165	\$155.00	LODE	ACTIVE
	AMC141874	AMC141709	15#100			ACTIVE
	1110111075	AMC141709	TS #166	\$155.00	LODE	ACTIVE
	AMC141875	ANIC 141709	1.5	\$155.00	LODE	ACTIVE
1	AMC141876	AMC141709	TS #167	\$155.00	LUDE	7,01172

NO WARRANTY IS MADE BY BLM FOR USE OF THE DATA FOR PURPOSES NOT INTENDED BY BLM JABA (US) Inc.

5610 E. Sutler lane Tucson, AZ 85712 (520) 907-9492

U.S. Department of the Interior Bureau of Land Management Arizona State Office One North Central Avenue Phoenix, Arizona 85004-4427 PHOENIX, ARIZONA

RECEIVED

RECEIVED

RE: 2019 Payment for Maintenance Fee towards ESB Claim Group

Dear BLM Official,

Please find enclosed the Certificate of Payment for Rental and Maintenance Fees covering (1) ESB unpatented lode mining claim located in Pima County, AZ. We understand the 2018-2019 rental fee is (\$155) per claim site, this making a total of one hundred fifty five dollars (\$155.00). A company check in this amount is attached.

Thank you for your time and attention to our request.

Yours Very Truly,

James A. Briscoe, President JABA (US) Inc.

			1					
MAINTEN	ANCE FEE PAYI	MENT			- 111		<u></u>	
Claimant I	Name: <u>JABA US</u>	SINC			PHOENIX. ARIZONA	2010 AUG 31 A 11:	Z .	
Address: 5610 E. Sutler Lane				BLM Date	Z	AUG.	AR	
City: Tuc	sonSta	te: <u>AZ</u> Zip: <u>85712</u>		Stamp	.≅	· 🔻 ω 🐇		
		2			AR		ECEIVE	
E-mail add	dress: jbriscoe@	<u>libertystaruranium.co</u> m			170	P §	20	
Signature	1. 1. 70				Z		77	
☐ Che	ck here if this is a	change of address.				N	79 	
LINE NO.	AMC NUMBER	CLAIM/SITE NAME	COUNTY RE		TWP	RNG	SEC	
1		Please See Attached						
		·						
2	<u> </u>							
3							<u> </u>	
4								
5								
6								
7								
8							<u> </u>	
9			,					
10	1			•	¢155 -			
List additional claims on Form MCF114.			No. of Clair	ns*:	X Φ133 - Init			
			1					
Bureau	of Land Manage	ment	For BLM Use	:				
Arizona State Office www.blm.gov/az/			FUI DENI USE	- Chi				

* \$155 per lode mining claim, mill site, or tunnel site; and \$155 for each 20 acres or portion thereof for each placer mining claim.

Form: MCF112 Revised July 2014

DEPARTMENT OF THE INTERIOR BUREAU OF LAND MANAGEMENT Mining Claims

Zip:

85712-5237

CUSTOMER INFORMATION

AZ

Admin State: Geo State: Claimant: Address:

JABA US INC 5610 E SUTLER LN

City:

TUCSON

35766

Customer ID: Number of ACTIVE Cases:

\$4,030.00	\$155.00 for	AMC349861	(ESR #186

State:

Serial Number	Lead Serial Number	Claim Name	Required MF	C T	
AMC349855	AMC349854	ESB #180		Case Type	Dispostion
AMC349856	AMC349854	ESB #100	\$155.00		ACTIVE
AMC349857	AMC349854	ESB #102	\$155.00	LODE	ACTIVE
AMC349858	AMC349854		\$155.00	LODE	ACTIVE
MC349859	AMC349854	ESB #103	\$155.00	LODE	ACTIVE
MC349000		ESB #184	\$155.00	LODE	AGTIVE
	AMC349854	ESB #185	\$155.00	LODE	ACTIVE
AMC349861	AMC349854	ESB #186	\$155.00	LODE	ACTIVE
MC349862	AMC349854	ESB #187	\$155.00		
MC949869	AMC349854	ESD #100	3155.00		ACTIVE
MC349804	AMC349854	E3B #189	\$155.00		ACTIVE
MC349805	AMC349854	ESB #190			ACTIVE
MC349866	AMC349854	ESB #191	\$155.00		ACTIVE
MC349868	AMC349854	ESD #193	\$155.00		ACTIVE
MC349870	AMC349854	ESB #195	\$155.00		ACTIVE
MC349874	AMC349854		\$155.00	LODE	ACTIVE
MC349875	AMC349854	ESB #238	\$155.00	LODE	AGTIVE
MC349877		ESB #240	\$155.00	LODE	ACTIVE
MC349878	AMC349854	ESB #242	\$155.00	LODE	AGTIVE
	AMC349854	ESB #243	\$155.00	ODF	AGTIVE
MG349879	AMG349854	ESB #244	\$155.00		
MC349880	AMC349854	ESB #245	\$155.00		ACTIVE
MC349882	AMC349854	ESB #247	\$155.00		ACTIVE
MC349883	AMC349854	E3B #248			ACTIVE
//C349884	AMC349854	ESB#249	\$155.00 L		ACTIVE
AC349885	AMC349854	E6B #250	\$155.00 L		ACTIVE
4C349886	AMC349854	ESB #251	\$155.00 L		ACTIVE
	1	LOD #251	\$155.00 L	ODE	ACTIVE

NO WARRANTY IS MADE BY BLM FOR USE OF THE DATA FOR PURPOSES NOT INTENDED BY BLM

Page 2 of 2

Date and Time Run: 8/29/2018 1:42:41 PM

DEPARTMENT OF THE INTERIOR BUREAU OF LAND MANAGEMENT Mining Claims

Social Number Lead Serial Number Claim Name	Required MF	Case Type	Dispostion
Serial Number Lead Serial Number Claim Name AMC349854 ESB #301	\$155.00	LODE	ACTIVE

NO WARRANTY IS MADE BY BLM FOR USE OF THE DATA FOR PURPOSES NOT INTENDED BY BLM





THE NUE 31 A 11: 10 PHOENIX, ARIZONA

BLM AZ STATE OFFICE

ישטיי טיש וטש

https://www.fedex.com/shipping/html/en/PrintlFrame.html

(520) 907-9492 ORIGIN ID:TUSA (520) 907-9492 JAMES A BRISCOE LIBERTY STAR URANIUM & METALS CORP. 5610 E. SUTLER LANE

TUCSON, AZ 85712 UNITED STATES US

TO BUREAU OF LAND MANAGEMENT

1 N CENTRAL AVE STE 800 PHOENIX AZ 85004 (602) 417-9528



TRK# 7730 9750 1453

FRI - 31 AUG 10:30A MORNING 2DAY

ASR 85004 PHX







FedEx 7730 9750 1453

FRI - 31 AUG 10:30A MORNING 2DAY ASR 85004 AZ-US PHX

Shipping, Meet Sustain Now, getting it there on ting there sustainably, because Target Neutral to use carbour envelope shipment. Of courfrom 100% recycled contents

It's part of EarthSmart®——Fi more sustainable world.

Go to earthsmart.fedex.com

#1790381 08/29 552J1/3309/DCAS

ts Only

ith the container and ns and conditions and pplicable FedEx yrrent FedEx Service

ess services, to fedex.com, on.

earth smart FedEx carbonenvelope s

United States Department of the Interior Bureau of Land Management

Receipt

DIV OF LANDS, MINRLS & ENERGY ONE N CENTRAL AVE PHOENIX, AZ 85004 -4427 Phone: 602-417-9200

No:

4255312

Transaction #: 4370849

Date of Transaction: 09/04/2018

CUSTOMER:

LIBERTY STAR URANIUM & METALS CORP

5610 E SUTLER LN

TUCSON,AZ 85712-5237 US

LINE #	QTY	DESCRIPTION	REMARKS	UNIT PRICE	TOTAL
1	1.00	LOCATABLE MINERALS / MINING CLAIMS- NOT NEW-UNADJUD,ONE AUTH NO. ONLY / MINING CLAIM MONEY RECEIVED CASES: AMC411030/\$14880.00	MAINT 2019/96	- n/a -	14880.00
			TOT	AL: \$1	4,880.00

	PAYMENT INFORMATION					
1	AMOUNT:	10230.00	POSTMARKED: N/A			
	TYPE:	CHECK	RECEIVED: 08/31/2018			
	CHECK NO:	2191				
		LIBERTY STAR URANIUM & METALS CORP 5610 E SUTLER LN TUCSON AZ 85712-5237 US				
2	AMOUNT:	4495.00	POSTMARKED: N/A			
	TYPE:	CHECK	RECEIVED: 08/31/2018			
	CHECK NO:	2192				
		LIBERTY STAR URANIUM & META 5610 E SUTLER LN TUCSON AZ 85712-5237 US	ALS CORP			
3	AMOUNT:	155.00	POSTMARKED: N/A			
	TYPE:	CHECK	RECEIVED: 08/31/2019			
	CHECK NO:	2193				
		LIBERTY STAR URANIUM & METALS CORP 5610 E SUTLER LN TUCSON AZ 85712-5237 US				

	REMARKS	
Copied exact	ly as is - the	

This receipt was generated by the automated BLM Collections and Billing System and is a paper representation of a portion of the official electronic record contained therein.

United States Department of the Interior Bureau of Land Management

Receipt

DIV OF LANDS, MINRLS & ENERGY ONE N CENTRAL AVE PHOENIX, AZ 85004 -4427 Phone: 602-417-9200

No:

4256048

Transaction #: 4371592
Date of Transaction: 09/05/2018

CUSTOMER:

LIBERTY STAR URANIUM & METALS CORP
5610 E SUTLER LN
TUCSON,AZ 85712-5237 US

LINE #	QTY	DESCRIPTION	REMARKS	UNIT PRICE	TOTAL	
1	1.00		MAINT 2019/96	- n/a -	14880.00	
	TOTAL: \$14,880					

77	PAYMENT INFORMATION					
1	AMOUNT:	10230.00	POSTMARKED:	N/A		
	TYPE:	CHECK	RECEIVED:	08/31/2018		
	CHECK NO:	2191				
		LIBERTY STAR URANIUM & METALS CORP BOX 32909 TUCSON AZ 85751 US				
2	AMOUNT:	4495.00	POSTMARKED:	N/A		
	TYPE:	CHECK	RECEIVED:	08/31/2018		
	CHECK NO:	2192				
	NAME:	LIBERTY STAR URANIUM & META BOX 32909 TUCSON AZ 85751 US	LS CORP			
3	AMOUNT:	155.00	POSTMARKED:	N/A		
	TYPE:	CHECK	RECEIVED:	08/31/2018		
	CHECK NO:	2193				
	NAME:	LIBERTY STAR URANIUM & METALS CORP BOX 32909 TUCSON AZ 85751 US				

This receipt was generated by the automated BLM Collections and Billing System and is a paper representation of a portion of the official electronic record contained therein.

411030

United States Department of the Interior Bureau of Land Management

Receipt

DIV OF LANDS, MINRLS & ENERGY ONE N CENTRAL AVE PHOENIX, AZ 85004 -4427 Phone: 602-417-9200

No:

4256048

Transaction #: 4371592
Date of Transaction: 09/05/2018

CUSTOMER:

COSTONIER.

LIBERTY STAR URANIUM & METALS CORP

5610 E SUTLER LN

TUCSON,AZ 85712-5237 US

LINE #	QTY	DESCRIPTION	REMARKS	UNIT PRICE	TOTAL
1	1.00	LOCATABLE MINERALS / MINING CLAIMS- NOT NEW-UNADJUD,ONE AUTH NO. ONLY / MINING CLAIM MONEY RECEIVED CASES: AMC411030/\$14880.00	MAINT 2019/96	- n/a -	14880.00
			TOT	AL: \$1	4,880.00

	PAYMENT INFORMATION					
1	AMOUNT:	10230.00	POSTMARKED: N/A			
	TYPE:	CHECK	RECEIVED: 08/31/2018			
	CHECK NO:	2191				
	/// · · · · · · · · · · · · · · · · · ·	LIBERTY STAR URANIUM & METALS CORP BOX 32909 TUCSON AZ 85751 US				
2	AMOUNT:	4495.00	POSTMARKED: N/A			
	TYPE:	CHECK	RECEIVED: 08/31/2018			
	CHECK NO:	2192				
	NAME:	LIBERTY STAR URANIUM & META BOX 32909 TUCSON AZ 85751 US	ALS CORP			
3	AMOUNT:	155.00	POSTMARKED: N/A			
100	TYPE:	CHECK	RECEIVED: 08/31/2018			
	CHECK NO:	2193				
	NAME:	LIBERTY STAR URANIUM & METALS CORP BOX 32909 TUCSON AZ 85751 US				

R	EN	// A	R	KS
1			11	

This receipt was generated by the automated BLM Collections and Billing System and is a paper representation of a portion of the official electronic record contained therein.

daily.cbs.MC.20180904_09042104.outAZ

DEPARTMENT OF INTERIOR BUREAU OF LAND MANAGEMENT

CBS COLLECTIONS IMPORT

daily.cbs.MC.20180904_09042104.out AZ

REJECTED TRANSACTIONS

Sep 4 21:06

TRANS
TYPE SERIAL NUMBER ACTION DT CODE REMARKS

PEND RECEIPT NO CBS ID ADDITIONAL INFORMATION

ADD AMC411030 08312019 392 \$155.00;1

4255312 2616248 TRANS ID: 4370849

FUTURE DATES NOT ALLOWED FOR MINING CLAIMS CASES

LOOKS LIKE
A TYPO ON
THE CBS
TRANSACTION.

CBS OFFC: LLAZ920000 CBS LOGIN: TCOLADON

CASE TYPE: 384101

United States Department of the Interior Bureau of Land Management

Receipt

DIV OF LANDS, MINRLS & ENERGY ONE N CENTRAL AVE PHOENIX, AZ 85004 -4427 Phone: 602-417-9200

No:

4255312

Transaction #: 4370849
Date of Transaction: 09/04/2018

CUSTOMER:

LIBERTY STAR URANIUM & METALS CORP
5610 E SUTLER LN
TUCSON,AZ 85712-5237 US

LINE #	QTY		REMARKS	UNIT PRICE	TOTAL
1	1.00	LOCATABLE MINERALS / MINING CLAIMS- NOT NEW-UNADJUD,ONE AUTH NO. ONLY / MINING CLAIM MONEY RECEIVED CASES: AMC411030/\$14880.00	MAINT 2019/96	- n/a -	14880.00
			TOT	AL: S1	4.880.00

	PAYMENT INFORMATION					
1	AMOUNT:		POSTMARKED: N/A			
	TYPE:	CHECK	RECEIVED: 08/31/2018			
	CHECK NO:	2191				
	NAME:	LIBERTY STAR URANIUM & METALS CORP 5610 E SUTLER LN TUCSON AZ 85712-5237 US				
2	AMOUNT:	4495.00	POSTMARKED: N/A			
	TYPE:	CHECK	RECEIVED: 08/31/2018			
	CHECK NO:					
	NAME:	LIBERTY STAR URANIUM & META 5610 E SUTLER LN TUCSON AZ 85712-5237 US	LS CORP			
3	AMOUNT:	155.00	POSTMARKED: N/A			
	TYPE:	CHECK	RECEIVED: 08/31/2019			
,	CHECK NO:					
	NAME:	LIBERTY STAR URANIUM & METALS CORP 5610 E SUTLER LN TUCSON AZ 85712-5237 US				

Run Date: 07/20/17

DEPARTMENT OF THE INTERIOR BUREAU OF LAND MANAGEMENT MINING CLAIMS

MC Maintenance Fees Paid Through the BLM Pay Portal

CBS Receipt: 3869443

Printed For Lead File # AMC411030

Run Time: 10:48 AM

Agency Tracking ID: 1498148242

Assessment Year: 2018

Number of BLM Serial Nr: 9

Paid On: 06/22/2017

Total Amount Paid: \$1,395.00

Claim Name	BLM Serial No	Lead File No	Amount Paid
TS 168	AMC411030	AMC411030	\$155.00
TS 169	AMC411031	AMC411030	\$155.00
TS 170	AMC411032	AMC411030	\$155.00
TS 171	AMC411033	AMC411030	\$155.00
TS 172	AMC411034	AMC411030	\$155.00
TS 173	AMC411035	AMC411030	\$155.00
TS 174	AMC411036	AMC411030	\$155.00
TS 175	AMC411037	AMC411030	\$155.00
TS 176	AMC411038	AMC411030	\$155.00

United States Department of the Interior Bureau of Land Management

Receipt

BUSINESS & SUPPORT SVCS DIV ONE N CENTRAL AVE SUITE 800 PHOENIX, AZ 85004 -4427 Phone: 602-417-9200

No:

3869443

Transaction #: 3978414

Date of Transaction: 06/22/2017

CUSTOMER:

JIM BRISCOE JABA INC. 5610 E SUTLER LANE TUCSON,AZ 85712 US

LINE #	QTY	DESCRIPTION	REMARKS	UNIT PRICE	TOTAL
1	1.00	LOCATABLE MINERALS / MINING CLAIMS- NOT NEW-UNADJUD,ONE AUTH NO. ONLY / MINING CLAIM MONEY RECEIVED CASES: AMC411030/\$1395.00		- n/a -	1395.00
			TOTA	AL: S	1,395.00

		PAYMENT INFORMATION		
NOTE: It	ems will appear on o	credit card statement as "BLM O Mining	Claim".	
1	AMOUNT:	1395.00	POSTMARKED:	N/A
	TYPE:	CREDIT CARD	RECEIVED:	06/22/2017
		JIM BRISCOE JABA INC. 5610 E SUTLER LANE TUCSON AZ 85712 US		
	CARD NO:	XXXXXXXXXXXX6748	AUTH CODE:	32445G
	NAME ON CARD:	JIM BRISCOE JABA INC.		
	EXPIRES:	03/2021		
	SIGNATURE:			

REMARKS	

This receipt was generated by the automated BLM Collections and Billing System and is a paper representation of a portion of the official electronic record contained therein.



United States Department of the Interior Bureau of Land Management Arizona State Office One North Central Avenue Phoenix, Arizona 85004·2203 PHOENIX. ARIZONA

Re: Filing- 2017 Certificate of Payment for Rental & Maintenance Fees

Dear BLM Official,

Please find the enclosed the Certificate of Payment for Rental and Maintenance Fees covering fifty seven (57) HM and nine (9) TS unpatented lode mining claims located in Cochise County, AZ. We understand the 2016-2017 maintenance fee is \$155 per claim, this making a total of ten thousand two hundred thirty dollars (\$10,230). A company check in this amount is attached.

Thank you for your time and attention to our request.

Very truly yours.

James A. Briscoe

CEO

Liberty Star Uranium & Metals Corp.

520-907-9492

JBriscoe@LibertyStarUranium.com



UNITED STATES DEPARTMENT OF THE INTERIOR BUREAU OF LAND MANAGEMENT

MAINTENANCE FEE PAYMENT FORM FOR LODE CLAIMS, MILL SITES, AND TUNNEL SITES

Remitter Name: <u>Liberty Star Uranium & Metals Corp.</u> Mailing Address: <u>5610 E.Sutler Lane</u>	
City, State, Zip: Tucson, AZ 85712 Check here if this is a change of address.	
	No. of claims/sites 66 x \$155 x \$140 per claim/site Total due BLM \$10,230

- 1. The maintenance fee may be paid by cash, check, money order, Bureau of Land Management (BLM) Declining Deposit Account, or credit card (VISA, American Express, Discover, or MasterCard). Payments must be remitted to the BLM State Office where your claim or site is recorded and received on or before September 1. If the payment is mailed, the envelope must be postmarked by a bona fide delivery service on or before September 1 and received at the proper BLM State Office within 15 calendar days after the due date. Payments may also be made by telephone using a credit card. A complete listing of BLM State Offices with their addresses and phone numbers can be found at http://www.blm.gov.
- 2. The maintenance fee for the following claim(s)/site(s) applies to the assessment year 2016-2017

CLAIM/SITE NAME	BLM SERIAL NO.
Please See Attached	
	PH 701b
	OF J
	× 2
	D P
	170
a separate sheet for additional claim/site names, serial numb	Z P F

Run Date: 06/28/16

DEPARTMENT OF THE INTERIOR BUREAU OF LAND MANAGEMENT MINING CLAIMS

Customer Information - WITH Serial No. and Claim Name

ACTIVE CLAIMS

Admin State: AZ Geo State: AZ

LIBERTY STAR URANIUM & METALS

5610 E SUTLER LN TUCSON, AZ 85712-5237

09:58 AM Run Time:

Page 1 of 2

5610 E SUTLER LN TUCSON, AZ 85712-5237			CUSTOMER ID: 2264607
Serial No.	Claim Name/Number	Lead Serial No.	Disposition
AMC411030	TS 168	AMC411030	ACTIVITY
AMC411031	TS 169	AMC411030	ACTIVE ACTIVE
AMC411032	TS 170	AMC411030	ACTIVE
AMC411033	TS 171	AMC411030	ACTIVE
AMC411034	TS 172	AMC411030	
AMC411035	TS 173	AMC411030	ACTIVE
AMC411036	TS 174	AMC411030	ACTIVE ACTIVE
AMC411037	TS 175	AMC411030	ACTIVE
AMC411038	TS 176	AMC411030	ACTIVE
AMC411039	HM 87	AMC411039	ACTIVE
AMC411040	HM 88	AMC411039	
AMC411041	HM 89	AMC411039	ACTIVE
AMC411042	HM 90	AMC411039	ACTIVE ACTIVE
AMC411043	HM 91	AMC411039	ACTIVE
AMC411044	HM 92	AMC411039	ACTIVE
AMC411045	HM 93	AMC411039	ACTIVE
AMC411046	HM 94	AMC411039	ACTIVE
AMC411047	HM 95	AMC411039	ACTIVE
AMC411048	HM 96	AMC411039	ACTIVE
AMC411049	HM 97	AMC411039	ACTIVE
AMC411050	HM 98	AMC411039	ACTIVE
AMC411051	HM 99	AMC411039	ACTIVE
AMC411052	HM 100	AMC411039	ACTIVE
AMC411053	HM 101	AMC411039	ACTIVE
AMC411054	HM 102	AMC411039	ACTIVE
AMC411055	HM 103	AMC411039	ACTIVE
AMC411056	HM 104	AMC411039	ACTIVE
AMC411057	HM 105	AMC411039	ACTIVE
AMC411058	HM 106	AMC411039	ACTIVE
AMC411059	HM 107	AMC411039	ACTIVE
AMC411060	HM 108	AMC411039	ACTIVE
AMC411061	HM 109	AMC411039	ACTIVE
AMC411062	HM 110	AMC411039	ACTIVE
AMC411063	HM 111	AMC411039	ACTIVE
AMC411064	HM 112	AMC411039	
AMC411065	HM 113	AMC411039	ACTIVE AC
AMC411066	HM 114	AMC411039	ACTIVE _ >
AMC411067	HM 115	AMC411039	ACTAVE 1 STORY
AMC411068	HM 116	AMC411039	ACTIVE AND CO
AMC411069	HM 117	AMC411039	2 2 mm
AMC411070	HM 118	AMC411039	ACTIME TO
AMC411071	HM 119	AMC411039	ACTIVE D
AMC411072	HM 120	AMC411039	ACT C
			A P P P P P P P P P P P P P P P P P P P
			<u>م</u>

NO WARRANTY IS MADE BY BLM FOR USE OF THE DATA FOR PURPOSES NOT INTENDED BY BLM Run Date: * 06/28/16

DEPARTMENT OF THE INTERIOR BUREAU OF LAND MANAGEMENT MINING CLAIMS

Customer Information - WITH Serial No. and Claim Name

ACTIVE CLAIMS

Page 2 of 2

09:58 AM

Run Time:

Serial No.	Claim Name/Number	Lead Serial No.	Disposition
AMC411073	HM 121	AMC411039	
AMC411074	HM 122	AMC411039	ACTIVE
AMC411075	HM 123		ACTIVE
AMC411075	HM 124	AMC411039	ACTIVE
AMC411077		AMC411039	ACTIVE
	HM 125	AMC411039	ACTIVE
AMC411078	HM 126	AMC411039	ACTIVE
AMC411079	HM 127	AMC411039	ACTIVE
AMC411080	HM 128	AMC411039	ACTIVE
AMC411081	HM 129	AMC411039	ACTIVE
AMC411082	HM 130	AMC411039	ACTIVE
AMC411083	HM 131	AMC411039	ACTIVE
AMC411084	HM 132	AMC411039	ACTIVE
AMC411085	HM 133	AMC411039	ACTIVE
AMC411086	HM 134	AMC411039	ACTIVE
AMC411087	HM 135	AMC411039	ACTIVE
AMC411088	HM 136	AMC411039	ACTIVE
AMC411089	HM 137	AMC411039	ACTIVE
AMC411090	HM 138	AMC411039	ACTIVE
AMC411091	HM 139	AMC411039	
AMC411092	HM 140	AMC411039	ACTIVE
AMC411093	HM 141	AMC411039	ACTIVE
AMC411094	HM 142		ACTIVE
AMC411095	HM 143	AMC411039	ACTIVE
Number of ACTIVE cas		AMC411039	ACTIVE

ZOIL JUL 22 A 9: 40

United States Department of the Interior Bureau of Land Management

Receipt

DIV OF LANDS, MINRLS & ENERGY ONE N CENTRAL AVE PHOENIX, AZ 85004 -4427 Phone: 602-417-9200

No:

3613134

Transaction #: 3716678

Date of Transaction: 07/25/2016

CUSTOMER:

LIBERTY STAR URANIUM & METALS CORP

5610 E SUTLER LN

TUCSON,AZ 85712-5237 US

LINE #	QTY	DESCRIPTION	REMARKS	UNIT PRICE	TOTAL
1	1.00	LOCATABLE MINERALS / MINING CLAIMS- NOT NEW-UNADJUD,ONE AUTH NO. ONLY / MINING CLAIM MONEY RECEIVED CASES: AMC411030/\$10230.00	MAINT FEE 2017 - 66	- n/a -	10230.00
			ТОТ	AI. \$1	0 230 00

		PAYMENT INFORMATION		
1	AMOUNT:	10230.00	POSTMARKED:	07/21/2016
	TYPE:	CHECK	RECEIVED:	07/22/2016
	CHECK NO:	2122		
	NAME:	LIBERTY STAR URANIUM & META	LS CORP	
		PO BOX 32909 TUCSON AZ 85751 US		

REMARKS	

This receipt was generated by the automated BLM Collections and Billing System and is a paper representation of a portion of the official electronic record contained therein.



ORIGIN ID:TUSA MARY PERRY 5610 SUTLER LANE

(520) 721-1375

SHIP DATE: 21JUL16 ACTWGT: 0.50 LB CAD: 101030946/INET3790

TUCSON, AZ 85712 UNITED STATES US

BILL SENDER

BUSINESS & SUPPORT SVCS. DIVISION US DEPT OF THE INTERIOR, BLM 1 N CENTRAL AVE STE 800

544J15CBDJ14EB

PHOENIX AZ 85004

REF. MAINTENANCE FEES LIBSR&JABA



TRK# 7768 1634 5888

XH ZSYA

FRI - 22 JUL 3:00P STANDARD OVERNIGHT

85004

AZ-US PHX



Do not ship liquids, blood, or clinical specimens in this packaging

Insert shipping document here.


BLM AZ STATE OFFICE 2016 JUL 22 A 9:51 PHOENIX, ARIZONA

Envelope

Express

earthsmart
FedEx carbon-neutral
envelope shipping





United States Department of the Interior Bureau of Land Management Arizona State Office One North Central Avenue Phoenix, Arizona 85004·2203

Re: Filing- 2016 Certificate of Payment for Rental & Maintenance Fees

Dear BLM Official.

Please find the enclosed the Certificate of Payment for Rental and Maintenance Fees covering fifty seven (57) HM and nine (9) TS unpatented lode mining claims located in Mohave County, AZ. We understand the 2015-2016 maintenance fee is \$155 per claim, this making a total of ten thousand two hundred thirty dollars (\$10,230). A company check in this amount is attached.

Thank you for your time and attention to our request.

Very truly yours,

James A. Briscoe

CEO

Liberty Star Uranium & Metals Corp.

520-907-9492

JBriscoe@LibertyStarUranium.com





UNITED STATES DEPARTMENT OF THE INTERIOR BUREAU OF LAND MANAGEMENT

MAINTENANCE FEE PAYMENT FORM FOR LODE CLAIMS, MILL SITES, AND TUNNEL SITES

	No. of claims/sites 66 x \$155 per claim/site Total due BLM \$ 10230	
Check here if this is a change of address.	FOR COUNTY RECORDER'S USE	
City, State, Zip: Tucson, AZ 85712		
Mailing Address: 5610 E. Sutler Lane		
Remitter Name: Liberty Star Uranium & Metals Corp.		

- 1. The maintenance fee may be paid by cash, check, money order, Bureau of Land Management (BLM) Declining Deposit Account, or credit card (VISA, American Express, Discover, or MasterCard). Payments must be remitted to the BLM State Office where your claim or site is recorded and received on or before September 1. If the payment is mailed, the envelope must be postmarked by a bona fide delivery service on or before September 1 and received at the proper BLM State Office within 15 calendar days after the due date. Payments may also be made by telephone using a credit card. A complete listing of BLM State Offices with their addresses and phone numbers can be found at http://www.blm.gov.
- 2. The maintenance fee for the following claim(s)/site(s) applies to the assessment year 2016

CLAIM/SITE NAME	BLM SERIAL NO.
Please See Attached	
	71 71 15
	2 mark
	Au6 2
	A
	70
separate sheet for additional claim/site names, serial numb	

(Continued on page 2)

RECEIPT #3379983

DEPARTMENT OF THE INTERIOR **BUREAU OF LAND MANAGEMENT MINING CLAIMS**

Customer Information - WITH Serial No. and Claim Name

ACTIVE CLAIMS

Run # obCate: 07/27/2015 12:37

Page 1 of 2

CUSTOMER ID: 2264607

ACTIVE

Admin State: AZ Geo State: AZ

LIBERTY STAR URANIUM & METALS

5610 E SUTLER LN TUCSON, AZ 85712-5237

Serial No. Claim Name/Number Lead Serial No. Disposition AMC411030 TS 168 AMC411030 ACTIVE AMC411031 TS 169 AMC411030 ACTIVE AMC411032 TS 170 AMC411030 ACTIVE AMC411033 TS 171 AMC411030 ACTIVE AMC411034 TS 172 AMC411030 ACTIVE AMC411035 TS 173 AMC411030 ACTIVE AMC411036 TS 174 AMC411030 ACTIVE AMC411037 TS 175 AMC411030 ACTIVE AMC411038 TS 176 AMC411030 ACTIVE AMC411039 HM 87 AMC411039 ACTIVE AMC411040 HM 88 AMC411039 ACTIVE AMC411041 HM 89 AMC411039 ACTIVE AMC411042 HM 90 AMC411039 ACTIVE AMC411043 AMC411039 HM 91 ACTIVE AMC411044 HM 92 AMC411039 ACTIVE AMC411045 HM 93 AMC411039 ACTIVE AMC411046 HM 94 AMC411039 ACTIVE AMC411047 HM 95 AMC411039 ACTIVE AMC411048 HM 96 AMC411039 ACTIVE AMC411049 HM 97 AMC411039 ACTIVE AMC411050 HM 98 AMC411039 ACTIVE AMC411051 HM 99 AMC411039 ACTIVE AMC411052 HM 100 AMC411039 ACTIVE AMC411053 HM 101 AMC411039 ACTIVE AMC411054 HM 102 AMC411039 ACTIVE AMC411055 HM 103 AMC411039 ACTIVE AMC411056 HM 104 AMC411039 ACTIVE AMC411057 HM 105 AMC411039 ACTIVE AMC411058 HM 106 AMC411039 ACTIVE AMC411059 HM 107 AMC411039 ACTIVE AMC411060 HM 108 AMC411039 ACTIVE AMC411061 HM 109 AMC411039 ACTIVE AMC411062 HM 110 AMC411039 ACTIVE AMC411063 HM 111 AMC411039 ACTIVE AMC411064 HM 112 AMC411039 ACTIVE AMC411065 HM 113 AMC411039 ACTIVE AMC411066 HM 114 ACTIVE AMC411039 AMC411067 HM 115 AMC411039 ACTIVE) ⋗ AMC411068 HM 116 AMC411039 ACTIVE AMC411069 HM 117 AMC411039 ACTIVE AMC411070 HM 118 AMC411039 ACTIVE AMC411071 HM 119 AMC411039 ACTIVE AMC411072 HM 120 AMC411039

> NO WARRANTY IS MADE BY BLM FOR USE OF THE DATA FOR **PURPOSES NOT INTENDED BY BLM**

DEPARTMENT OF THE INTERIOR BUREAU OF LAND MANAGEMENT MINING CLAIMS

Customer Information - WITH Serial No. and Claim Name

Run # obCate: 07/27/2015 12:37

ACTIVE CLAIMS

un # obCate: 07/27	72010 12.07		Page 2 of 2
Serial No.	Claim Name/Number	Lead Serial No.	Disposition
AMC411073	HM 121	AMC411039	ACTIVE
AMC411074	HM 122	AMC411039	ACTIVE
AMC411075	HM 123	AMC411039	ACTIVE
AMC411076	HM 124	AMC411039	ACTIVE
AMC411077	HM 125	AMC411039	ACTIVE
AMC411078	HM 126	AMC411039	ACTIVE
AMC411079	HM 127	AMC411039	ACTIVE
AMC411080	HM 128	AMC411039	ACTIVE
MC411081	HM 129	AMC411039	ACTIVE
MC411082	HM 130	AMC411039	ACTIVE
MC411083	HM 131	AMC411039	ACTIVE
MC411084	HM 132	AMC411039	ACTIVE
MC411085	HM 133	AMC411039	ACTIVE
MC411086	HM 134	AMC411039	ACTIVE
MC411087	HM 135	AMC411039	ACTIVE
MC411088	HM 136	AMC411039	ACTIVE
MC411089	HM 137	AMC411039	ACTIVE
MC411090	HM 138	AMC411039	ACTIVE
MC411091	HM 139	AMC411039	ACTIVE
MC411092	HM 140	AMC411039	ACTIVE
MC411093	HM 141	AMC411039	ACTIVE
MC411094	HM 142	AMC411039	
MC411095	HM 143	AMC411039	ACTIVE ACTIVE

Number of ACTIVE cases: 66

BLM AZ STARE OFFICE

2015 AUG 27 A 10: 05

United States Department of the Interior Bureau of Land Management

Receipt

LANDS/RECREATION & PLANNING ONE N CENTRAL AVE PHOENIX, AZ 85004 -2203 Phone: 602-417-9200

No:

3379983

Transaction #: 3478250
Date of Transaction: 08/28/2015

CUSTOMER:

LIBERTY STAR URANIUM & METALS CORP
5610 E SUTLER LN
TUCSON,AZ 85712-5237 US

LINE #	QTY	DESCRIPTION	REMARKS	UNIT PRICE	TOTAL
1	1.00	· · · · · · · · · · · · · · · · · · ·	MAINT FEE PYMNT - 66 2016	- n/a -	10230.00
			TOT	AL: \$1	0,230.00

	PAYMENT INFORMATION								
1	AMOUNT:	10230.00 POSTMARKED: 08/26/20							
	TYPE:	CHECK RECEIVED: 08/27/2							
!	CHECK NO:	2094							
	NAME: LIBERTY STAR URANIUM & METALS CORP PO BOX 32909 TUCSON AZ 85751 US								

REMARKS	

This receipt was generated by the automated BLM Collections and Billing System and is a paper representation of a portion of the official electronic record contained therein.

AMC 411030 411039

UNITED STATES DEPARTMENT OF THE INTERIOR BUREAU OF LAND MANAGEMENT

MAINTENANCE FEE PAYMENT FORM FOR LODE CLAIMS, MILL SITES, AND TUNNEL SITES

Remitter Name: Liberty Star Uranium & Metals Corp.	
Mailing Address: 5610 E. Sutler Lane	
City, State, Zip: Tucson, AZ 85712	
Check here if this is a change of address.	FOR COUNTY RECORDER'S USE
	No. of claims/sites 66 x \$155 \times \frac{140}{x \frac{140}{9}} \text{ per claim/site} Total due BLM \frac{10,230}{3}

- 1. The maintenance fee may be paid by cash, check, money order, Bureau of Land Management (BLM) Declining Deposit Account, or credit card (VISA, American Express, Discover, or MasterCard). Payments must be remitted to the BLM State Office where your claim or site is recorded and received on or before September 1. If the payment is mailed, the envelope must be postmarked by a bona fide delivery service on or before September 1 and received at the proper BLM State Office within 15 calendar days after the due date. Payments may also be made by telephone using a credit card. A complete listing of BLM State Offices with their addresses and phone numbers can be found at http://www.blm.gov.
- 2. The maintenance fee for the following claim(s)/site(s) applies to the assessment year 2015 .

CLAIM/SITE NAME	BLM SERIAL NO.
Please See Attached	
r	
	70 70 70
	× = :
	9. 3. 20.NA
	2 85

Use a separate sheet for additional claim/site names, serial numbers, and claimant names and addresses.

(Continued on page 2)

JUL 15 2014

DEPARTMENT OF THE INTERIOR BUREAU OF LAND MANAGEMENT MINING CLAIMS

Customer Information - WITH Serial No. and Claim Name

ACTIVE CLAIMS

Run Date: 07/08/2014 02:46 PM

Page 1 of 2

Admin State: AZ Geo State: AZ

LIBERTY STAR URANIUM & METALS

5610 E SUTLER LN TUCSON, AZ 85712-5237

CUSTOMER ID: 2264607

Serial No.	Claim Name/Number	Lead Serial No.	Disposition
√ AMC411030	TS 168	AMC411030	ACTIVE
AMC411031	TS 169	AMC411030	ACTIVE
AMC411032	TS 170	AMC411030	ACTIVE
AMC411033	TS 171	AMC411030	ACTIVE
AMC411034	TS 172	AMC411030	ACTIVE
AMC411035	TS 173	AMC411030	ACTIVE
AMC411036	TS 174	AMC411030	ACTIVE
AMC411037	TS 175	AMC411030	ACTIVE
AMC411038	TS 176	AMC411030	ACTIVE
AMC411039	HM 87	AMC411039	ACTIVE
AMC411040	HM 88	AMC411039	ACTIVE
AMC411041	HM 89	AMC411039	ACTIVE
AMC411042	HM 90	AMC411039	ACTIVE
AMC411043	HM 91	AMC411039	ACTIVE
AMC411044	HM 92	AMC411039	ACTIVE
AMC411045	HM 93	AMC411039	ACTIVE
AMC411046	HM 94	AMC411039	ACTIVE
AMC411047	HM 95	AMC411039	ACTIVE
AMC411048	HM 96	AMC411039	ACTIVE
AMC411049	HM 97	AMC411039	ACTIVE
AMC411050	HM 98	AMC411039	ACTIVE
AMC411051	'HM 99	AMC411039	ACTIVE
AMC411052	HM 100	AMC411039	ACTIVE
AMC411053	HM 101	AMC411039	ACTIVE
AMC411054	HM 102	AMC411039	
AMC411055	HM 103	AMC411039	(Access
AMC411056	HM 104	AMC411039	ACTIVE ACTIVE
AMC411057	HM 105	AMC411039	The same of the sa
AMC411058	НМ 106	AMC411039	ACTIVE ACTIVE
AMC411059	HM 107	AMC411039	ACTIVE
AMC411060	HM 108	AMC411039	ACTIVE
AMC411061	HM 109	AMC411039	ACTIVE.
AMC411062	HM 110	AMC411039	ACTIVE
AMC411063	HM 111	AMC411039	ACTIVE
AMC411064	HM 112	AMC411039	ACTIVE O
AMC411065	HM 113	AMC411039	ACTIVE
AMC411066	HM 114	AMC411039	ACTIVE
AMC411067	HM 115	AMC411039	ACTIVE
AMC411068	HM 116	AMC411039	ACTIVE
AMC411069	HM 117	AMC411039	ACTIVE
AMC411070	HM 118	AMC411039	ACTIVE
AMC411071	HM 119	AMC411039	ACTIVE
AMC411072	HM 120	AMC411039	ACTIVE

NO WARRANTY IS MADE BY BLM FOR USE OF THE DATA FOR PURPOSES NOT INTENDED BY BLM

DEPARTMENT OF THE INTERIOR BUREAU OF LAND MANAGEMENT MINING CLAIMS

Customer Information - WITH Serial No. and Claim Name

ACTIVE CLAIMS

Run Date: 07/08/2014 02:46 PM

Page 2 of 2

Serial No.	Claim Name/Number	Lead Serial No.	Disposition
AMC411073	HM 121	AMC411039	ACTIVE
AMC411074	HM 122	AMC411039	ACTIVE
AMC411075	HM 123	AMC411039	ACTIVE
AMC411076	HM 124	AMC411039	ACTIVE
AMC411077	HM 125	AMC411039	ACTIVE
AMC411078	HM 126	AMC411039	ACTIVE
AMC411079	HM 127	AMC411039	ACTIVE
AMC411080	HM 128	AMC411039	ACTIVE
AMC411081	HM 129	AMC411039	ACTIVE
AMC411082	HM 130	AMC411039	ACTIVE
AMC411083	HM 131	AMC411039	ACTIVE
AMC411084	HM 132	AMC411039	ACTIVE
AMC411085	HM 133	AMC411039	ACTIVE
AMC411086	HM 134	AMC411039	ACTIVE
AMC411087	HM 135	AMC411039	ACTIVE
AMC411088	HM 136	AMC411039	ACTIVE
AMC411089	HM 137	AMC411039	ACTIVE
AMC411090	HM 138	AMC411039	ACTIVE
AMC411091	HM 139	AMC411039	ACTIVE
AMC411092	HM 140	AMC411039	ACTIVE
AMC411093	HM 141	AMC411039	ACTIVE
AMC411094	H M 142	AMC411039	ACTIVE
AMC411095	HM 143	AMC411039	ACTIVE

Number of ACTIVE cases: 66



United States Department of the Interior Bureau of Land Management Arizona State Office One North Central Avenue Phoenix, Arizona 85004·2203

Re: Filing- 2015 Certificate of Payment for Rental & Maintenance Fees

Dear BLM Official.

Please find the enclosed the Certificate of Payment for Rental and Maintenance Fees covering fifty-seven (57) HM and nine (9) TS unpatented lode mining claims, for a total of sixty-six (66) claims located in Cochise County, AZ. We understand the 2015 maintenance fee is \$155 per claim, this making a total of ten thousand two hundred and thirty dollars (\$10,230). A company check in this amount is attached.

Thank you for your time and attention to our request.

Very truly yours,

James A. Briscoe

CEO

Liberty Star Uranium & Metals Corp.

520-907-9492

JBriscoe@LibertyStarUranium.com

BLM AZ STATE DEFICE

1015 JUL 11 A 9:31



United States Department of the Interior Bureau of Land Management

Receipt

LANDS/RECREATION & PLANNING ONE N CENTRAL AVE PHOENIX, AZ 85004 -2203 Phone: 602-417-9200

No:

3076219

Transaction #: 3167419

Date of Transaction: 07/14/2014

CUSTOMER:

LIBERTY STAR URANIUM & METALS CORP

5610 E SUTLER LN

TUCSON,AZ 85712-5237 US

LINE #	QTY	DESCRIPTION	REMARKS	UNIT PRICE	TOTAL
1	1.00		MAINT FEE PYMNT (66) 2015	- n/a -	10230.00
			TOT	AL: \$1	0,230.00

	PAYMENT INFORMATION							
1	AMOUNT:	10230.00	POSTMARKED:	07/10/2014				
	TYPE:	CHECK	RECEIVED:	07/11/2014				
	CHECK NO: 2022							
	NAME: LIBERTY STAR URANIUM & METALS CORP PO BOX 32909 TUCSON AZ 85712-5237 US							

REMARKS	
	The second secon
	•

This receipt was generated by the automated BLM Collections and Billing System and is a paper representation of a portion of the official electronic record contained therein.

Instruct

- 1. Insert
- 2. Remov
- 3. Remov
- 4. Adher

From: (520) 721-1375 mary perry

5610 Sutler Lane

Tucson, AZ 85712

Origin ID: TUSA



SHIP TO: (602) 417-9528 Business & Support Svcs. Division
US Dept of the Interior, BLM
ONE N CENTRAL AVE STE 800

PHOENIX, AZ 85004



Ship Date: 10JUL14 ActWgt: 0.5 LB CAD: 101030946/INET3490

Delivery Address Bar Code

TRK# 0201



Ref# Invoice# PO# Dept#

7705 6815 2153

XH ZSYA

FRI - 11 JUL 10:30A PRIORITY OVERNIGHT

ASR

85004

AZ-US PHX

Page 1 of 1



© 2011 FedEx 158396 REV 1/11



United States Department of the Interior **Bureau of Land Management** Arizona State Office One North Central Avenue Phoenix, Arizona 85004 2203

Re: Filing-Notice of Intent to Hold and Payment of Rental & Maintenance Fee for 2013 Rental Year Assessments.

Dear BLM Official.

Please find the enclosed 2013 Notices of Intent to Hold and Certificate of Payment of Rental and Maintenance Fee covering fifty-seven (57) HM and nine (9) TS unpatented lode mining claims, for a total of sixty-six (66) claims. We understand the 2013 rental fee is \$140 per claim, this making a total of nine thousand two hundred and forty dollars (\$9,240). A company check in this amount is attached.

Thank you for your time and attention to our request.

Very truly yours,

James A. Briscoe

CEO

Liberty Star Uranium & Metals Corp.

520-907-9492

JBriscoe@LibertyStarUranium.com

NO. OF CLAIMS

AMOUNT

RECEIPT NO.

INIT.

** BLM-ASO**

Enclosures: (2) Notice of Intent to Hold and Certificate of Payment-(57) HM Claims Notice of Intent to Hold and Certificate of Payment-(9) TS Claims Check #



Recording rec	mested by	Liberty	Star I	Iranium	& Metals	Corp	5610 E.	Sutler	Lane	Tucson	A7. 8571
recording rec	juesteu by	LIDELLY	Dear C	JE GERRANE	or lancemin	Cuipin	DOTO IT.	Sutte	Lauton	I WCSUII,	FALL OSTE

STATE OF ARIZONA)

) \$5.

County of Pima

NOTICE OF INTENT TO HOLD AND CERTIFICATION OF PAYMENT OF RENTAL AND MAINTENANCE FEE IN LIEU OF AFFIDAVIT OF ANNUAL ASSESMENT WORK FOR THE UPCOMING ASSESMENT YEAR BEGINNING SEPTEMBER 1, 2012-2013

I, James A. Briscoe, being first duly sworn, deposes and says that:

1. I am the CEO and agent for <u>Liberty Star Uranium & Metals Corp.</u>, the owner of the following described unpatented lode mining claims situated in Cochise County, State of Arizona (the "claims"), the location notices of which are of record in said county, and in the records of the Arizona State Office of the Department of Interior, Bureau of Land Management under the serial numbers indicated as follows:

Name of Claim

County Records
Reception #

BLM Serial AMC No.

Name of Claim

See Attachment "A" attached hereto and made a part hereof by this reference

The "HM" claims are generally situated in:

Township 21 South, Range 23 East, Section(s) 1, 3, 9, 10, Gila and Salt River Meridian

- 2. Pursuant to 43 CFR 3833. 1-5 and the act of August 10, 1993 (107 Stat. 312, 1993), Owner has paid a rental/maintenance fee of \$140.00 per claim for each assessment year subsequent to said act, as required by said act, to the Bureau of Land Management in lieu of recording an Affidavit of Performance of Annual Assessment Work.
- 3. The name and address of the owner of Claims for which this Certificate/Affidavit is prepared is: <u>Liberty Star Uranium & Metals Corp. with offices at 5610 E. Sutler Ln, Tucson.</u>

 <u>Arizona, 85716, telephone (520) 721-1375, Attention: James A. Briscoe, CEO</u>

BLM AZ STATE OFFICE

THIS IS NOT A CHANGE OF ADDRESS

4. The claims are held and claimed by the owner for the valuable mineral contained therein.

DATED this / St day of August, 2012.

James A. Briscoe, CEO, Liberty Star Uranium & Metals Corp.

The foregoing instrument was acknowledged before me this _____ of August, 2012, by James A Briscoe, CEO of Liberty Star Uranium & Metals Corp., a Nevada Corporation, on behalf of said corporation.

Patricia ann adain.
Notary Public

Notary Pu

My Commission Expires:

april 24,2015



RECEIVED
BLM AZ STATE OFFICE
2012 AUG 13 A & 52



Attachment "A"

Claim	Reception #	BLM-AMC#
HM-87	2011-20805	411039
HM-88	2011-20806	411040
HM-89	2011-20807	411041
HM-90	2011-20808	411042
HM-91	2011-20809	411043
HM-92	2011-20810	411044
HM-93	2011-20811	411045
HM-94	2011-20812	411046
HM-95	2011-20813	411047
HM-96	2011-20814	411048
HM-97	2011-20815	411049
HM-98	2011-20816	411050
HM-99	2011-20817	411051
HM-100	2011-20818	411052
HM-101	2011-20819	411053
HM-102	2011-20820	411054
HM-103	2011-20821	411055
HM-104	2011-20822	411056
HM-105	2011-20823	411057
HM-106	2011-20824	411058
HM-107	2011-20825	411059
HM-108	2011-20826	411060
HM-109	2011-20827	411061
HM-110	2011-20828	411062
HM-111	2011-20829	411063
HM-112	2011-20830	411064
HM-113	2011-20831	411065
HM-114	2011-20832	411066
HM-115	2011-20833	411067
HM-116 HM-117	2011-20834	4110 <u>68</u> 411069
HM-117		411070
HM-119		411070
HM-120	2011-20838	411071
HM-121	2011-20839	411073
HM-122	2011-20840	411074
HM-123	2011-20841	411075
HM-124	2011-20842	411076
HM-125	2011-20843	411077
HM-126	2011-20844	411078_
HM-127	2011-20845	411079
HM-128	2011-20846	411080
HM-129	2011-20847	411081
HM-130	2011-20848	411082
HM-131	2011-20849	411083
HM-132	2011-20850	411084
HM-133	2011-20851	411085
HM-134	2011-20852	411086
HM-135	2011-20853	411087
HM-136	2011-20854	411088
		·

BLM AZ STATE OFFICE

PHOENIX, ARIZONA

12(2)





Attachment "A"

<u>Claim</u>	Reception #	BLM-AMC#
HM-137	2011-20855	411089
HM-138	2011-20856	411090
HM-139	2011-20857	411091
HM-140	2011-20858	411092
HM-141	2011-20859	411093
HM-142	2011-20860	411094
HM-143	2011-20861	411095

RECEIVED BLM AZ STATE OFFIC

PHOENIX, ARIZONA

Attachment A HM Claim Group, Cochise County, AZ



STATE OF ARIZONA)

) ss.

Name of Claim

County of Pima

NOTICE OF INTENT TO HOLD AND CERTIFICATION OF PAYMENT OF RENTAL AND MAINTENANCE FEE IN LIEU OF AFFIDAVIT OF ANNUAL ASSESMENT WORK FOR THE UPCOMING ASSESMENT YEAR BEGINNING SEPTEMBER 1, 2012-2013

I, James A. Briscoe, being first duly sworn, deposes and says that:

)

1. I am the CEO and agent for <u>Liberty Star Uranium & Metals Corp.</u>, the owner of the following described unpatented lode mining claims situated in Cochise County, State of Arizona (the "claims"), the location notices of which are of record in said county, and in the records of the Arizona State Office of the Department of Interior, Bureau of Land Management under the serial numbers indicated as follows:

County Records

Reception #

BLM Serial

AMC No.

See Attachment "A" attached hereto and made a part hereof by this reference

The "TS" claims are generally situated in:

Township 20 South, Range 22 East, Section(s) 12, 13, Gila and Salt River Meridian

2. Pursuant to 43 CFR 3833. 1-5 and the act of August 10, 1993 (107 Stat. 312, 1993), Owner has paid a rental/maintenance fee of \$140.00 per claim for each assessment year subsequent to said act, as required by said act, to the Bureau of Land Management in lieu of recording an Affidavit of Performance of Annual Assessment Work.

3. The name and address of the owner of Claims for which this Certificate/Affidavit is prepared is: <u>Liberty Star Uranium & Metals Corp.</u> with offices at 5610 E. Sutler Ln, Tucson. Arizona, 85716, telephone (520) 721-1375, Attention: James A. Briscoe, CEO

ILM AZ STATE OFFICE

1011 AUG 13 A 4 52

PHOENIX, ARIZONA



4. The claims are held and claimed by the owner for the valuable mineral contained therein.

DATED this / St day of August, 2012.

James A. Briscoe, CEO, Liberty Star Uranium & Metals Corp.

The foregoing instrument was acknowledged before me this _____ of August, 2012, by James A Briscoe, CEO of Liberty Star Uranium & Metals Corp., a Nevada Corporation, on behalf of said corporation.

Satriei ann Madaie Notary Public

My Commission Expires:

april 24,2015

PATRICIA ANN MADARIS
NOTARY PUBLIC - ARIZONA
PIMA COUNTY
My Comm. Expires April 24, 2015

2012 AUG 100 A 3103

RECEIVED BLMAZ STATE OFFIC

Claim	Reception #	BLM-AMC#
TS 168	2011-20360	411030
TS 169	2011-20361	411031
TS 170	2011-20362	411032
TS 171	2011-20363	411033
TS 172	2011-20364	411034
TS 173	2011-20365	411035
TS 174	2011-20366	411036
TS 175	2011-20367	411037
TS 176	2011-20368	411038

PHOENIX, ARIZONA

Attachment A TS Claim Group, Cochise County, AZ





United States Department of the Interior Bureau of Land Management

LANDS/RECREATION & PLANNING ONE N CENTRAL AVE PHOENIX, AZ 85004 -2203 Phone: 602-417-9200 Receipt

No:

2629783

11101101 002 117 7200	
Transaction #: 2710266	
Date of Transaction: 08/14/2012	
CUSTOMER:	
LIBERTY STAR URANIUM & METALS CORP	
5610 E SUTLER LN	
TUCSON,AZ 85712-5237 US	

LINE #	QTY	DESCRIPTION	REMARKS	UNIT PRICE	TOTAL	
1	1.00	CLAIM MONEY RECEIVED	MAINT FEE PAYMNT (66) 2013	- n/a -	9240.00	
	TOTAL: \$9,240.00					

		PAYMENT INFORMATION		
1	AMOUNT:	9240.00	POSTMARKED:	08/10/2012
,	TYPE:	CHECK	RECEIVED:	08/14/2012
	CHECK NO:	1708	·	
		LIBERTY STAR URANIUM AND N 5610 E SUTLER LN TUCSON AZ 85712-5237 US	METALS CORP	

REMARKS	

This receipt was generated by the automated BLM Collections and Billing System and is a paper representation of a portion of the official electronic record contained therein.

NOTICE!!

These documents have been scanned! Do not place un-scanned documents beneath this notice! Do not remove this notice from this file!

GPO Jacket No. 560-102 Print Order 61540 Rise Business Services, LLC Job=AZ15 5/16/2019



Box Number = AZ15055



Claim Begin-End: AMC411030-AMC411038

6 Location Notices-Amendments and Supporting Documents

MINING CLAIM STATUS REPORT

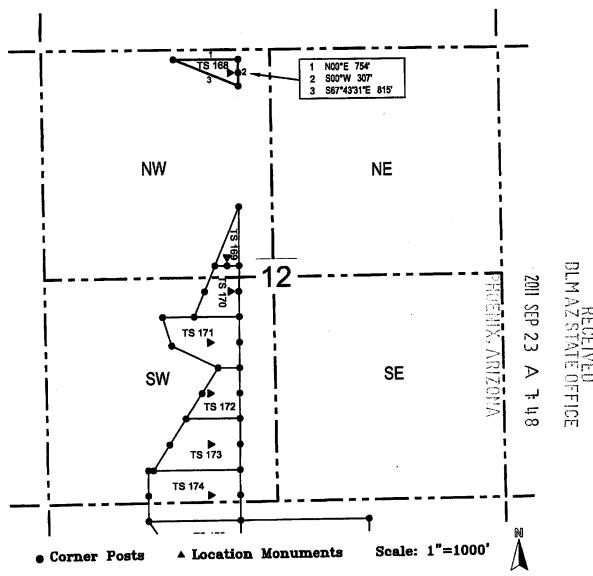
DATA ENTERED SEP 2 8 2011 CM LEAD SERIAL NUMBER AMC 41103	GEO Checked by
# OF CLAIMS & TYPE	CHARGES
#LODE	Location Fee @ \$34 = \$
#PLACER	Processing Fee @ \$15 = \$
# ASSOCIATION PLACER	Maintenance Fee @ \$140 = \$
# MILL SITE	Overage (+) \$
# TUNNEL SITE	Shortage (-) \$
	Other Fees \$
	TOTAL \$
ARE THERE ENOUGH LOCATORS? Yes () No ()	
Over-the-Counter () Mail ()	TIMELY FILED? Yes () No ()
	326 sec 1313, sec
T R	SEC
.T R	SEC
BLM () FOREST SERVICE ()	SUBJ TO PL 359: Yes () No ()
WILDERNESS AREA: No () Yes ()	
	SRHA () OTHER ()
RECONVEYED MINERALS ON BLM LANDS REQU	
OTHER () AMC 411032-4110 that were parented but Fed govt to Notices will be sent; AMC 411036-4 on ME Parented lands, therefore	YVOID () PVT MINERALS () WITHDRAWN LANDS () 36-portions of these claims are on lands as mineral estate but not open to mining 11038-portions of these claims appear to be Ted gout does not have surface or mineral about the mine on these lands bollowing claims (s) site (s) may be void or voidable.
	Signature of Claimant
***** FINA	L ADJUDICATION ************************************

DATE April 23, 2012 INITIALS RELUX

When recorded return to:
Liberty Star Uranium & Metals Corp.
attn: James Briscoe
5610 E. Sutler Ln.

5610 E. Sutler Ln. Tucson, AZ 85712

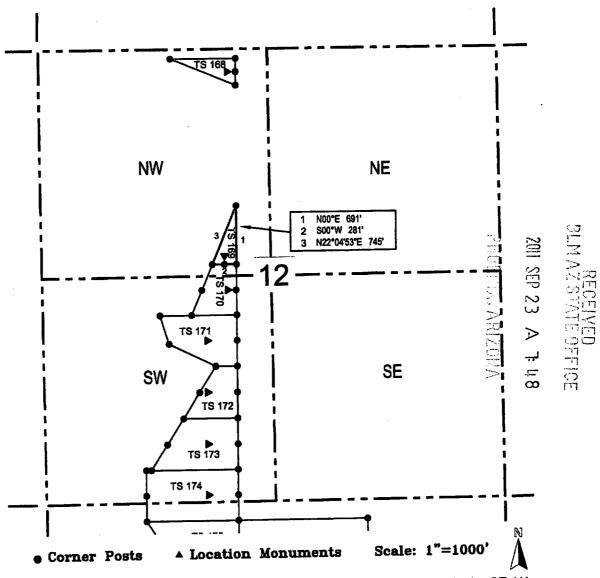
LOCATION NOTICE FOR LODE MINING CLAIM			F779
NOTICE IS HEREBY GIVEN that the TS 168	_	20II	3
lode mining claim has been locate	ed		AZ
by _Liberty Star Uranium & Metals Corp whose current mailing		× ~	SIL
address is _ 5610 E. Sutler Ln.			FIF
Tucson, AZ 85712		70	95
The general course of this claim iseast / west	and it is situated in _	Cochise	E E
County, Arizona. This claim is <u>approx. 754</u> feet in length and	approx. 309 feet in wi	idth. This clair	n runs
from the location monument on which this location notice is posted a	approximately50	feet in a	
easterly direction to the east end line and 338 feet	in a <u>westerly</u> direct	ion to the	
west end line. This claim is marked by six monuments, one end line of the claim. The location monument on which this notice is posted is situated with South, Range 22 East, Gila Salt River Base and Meridian, A of the following quarter section (s), section (s), Township (s) and Ran Township 20 South, Range 22 East, Gila Salt River Base and Meridian, A	hin Section 12 Arizona and this claim enge (s) NE 1/4 of the N	Township 20 encompasses W 1/4 of Sectio	0 portions
The locality of this claim with reference to some natural object or per	manent monument and	additional info	ormation
(if any) concerning its locality are as follows: 5441 feet south and 298 Section 1, Township 20 South, Range 22 East, to the northeast corner		least corner of	
DATED AND POSTED on the ground this 15th day of Scholland AGENT: SALI	stenler 2011.		
Metals Corp. 5610 E. Sutler Ln. Tucson, AZ 85712	12:10 p.m.		



- The above map depicts the TS 168 Lode Claim, which is located in the NE 1/4
 of the NW 1/4 of Section 12, Township 20 South, Range 22 East, Gila and
 Salt River Base and Meridian, Cochise County, Arizona, Tombstone Mining
 District.
- 2. The type of corner and location monuments used are wood 2"x2"x48" posts and metal tags with location information written thereon.
- 3. The bearings and distances in degrees and feet between claim corners are as depicted on the above map.

When recorded return to:
Liberty Star Uranium & Metals Corp.
attn: James Briscoe
5610 E. Sutler Ln.
Tucson, AZ 85712

LOCATION NOTICE FOR LODE MINING CLAIM	
NOTICE IS HEREBY GIVEN that theTS 169	2011 740
lode mining claim has been located	The state of the s
by _Liberty Star Uranium & Metals Corp whose current mailing	AZ ST SEP 2 ENIX
address is _ 5610 E. Sutler Ln.	STATE P 23 A
Tucson, AZ 85712	N
The general course of this claim isnorth / south	and it is situated in Cochise
County, Arizona. This claim is <u>approx. 691</u> feet in length and <u>approx. 691</u>	
from the location monument on which this location notice is posted app	proximately50 feet in a
southerly direction to the south end line and 296 feet in a	a <u>northerly</u> direction to the
north end line. This claim is marked by six monuments, one at	each corner and one at the center of each
end line of the claim.	
The location monument on which this notice is posted is situated within	Section12, Township20
South , Range 22 East , Gila Salt River Base and Meridian, Ariz	zona and this claim encompasses portions
of the following quarter section (s), section (s), Township (s) and Range Township 20 South, Range 22 East, Gila Salt River Base and Meridian, Arize	e (s) SE 1/4 of the NW 1/4 of Section 12, Dna, Tombstone Mining District.
The locality of this claim with reference to some natural object or perma	nent monument and additional information
(if any) concerning its locality are as follows: 7150 feet south and 2983 f	feet west of the northeast corner of
Section 1, Township 20 South, Range 22 East, to the northeast corner of	
DATED AND POSTED on the ground this Standard day of	nber 2011.
LOCATOR (s) Liberty Star Uranium & AGENT:	Extrap
Metals Corp.	7
5610 E. Sutler Ln. Tucson, AZ 85712	p.m.



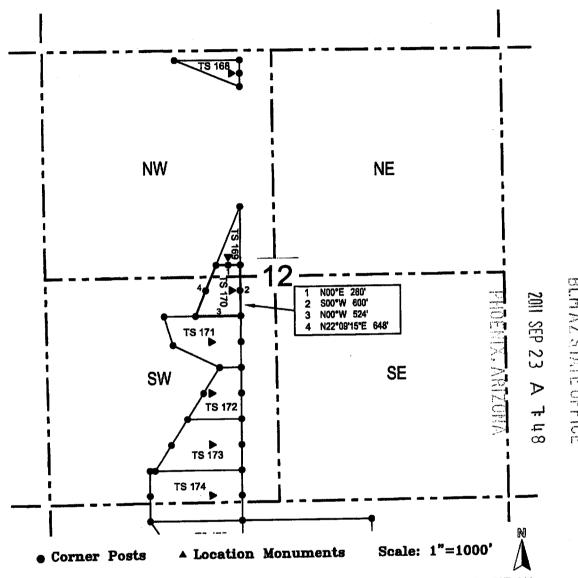
- The above map depicts the TS 169 Lode Claim, which is located in the SE 1/4
 of the NE 1/4 of Section 12, Township 20 South, Range 22 East, Gila and Salt
 River Base and Meridian, Cochise County, Arizona, Tombstone Mining
 District.
- 2. The type of corner and location monuments used are wood 2"x2"x48" posts and metal tags with location information written thereon.
- 3. The bearings and distances in degrees and feet between claim corners are as depicted on the above map.

When recorded return to:

Liberty Star Uranium & Metals Corp. attn: James Briscoe

attn: James Briscoe 5610 E. Sutler Ln. Tucson, AZ 85712

LOCATION NOTICE FOR LODE MINING CLAIM		an ing		0
NOTICE IS HEREBY GIVEN that theTS 170		3	2011	-3
lode mining claim has been located			A3S	AZ S
by Liberty Star Uranium & Metals Corp. whose current mailing		3	23	36
address is _ 5610 E. Sutler Ln.		50	\triangleright	可管
Tucson, AZ 85712		0		
The general course of this claim iseast / west	and it is situated in _	Coch	iseo	R
County, Arizona. This claim is <u>approx. 600</u> feet in length and <u>approx. 600</u>	ox. 524 feet in wie	ith. Thi	s claim	runs
from the location monument on which this location notice is posted app	roximately50	_ feet ir	n a	
easterly direction to the east end line and 353 feet in a	westerly direction	on to the	е	
end line. This claim is marked by six monuments, one at end line of the claim. The location monument on which this notice is posted is situated within	Section12, T	ownshi	ip <u>20</u>	_
South, Range 22 East, Gila Salt River Base and Meridian, Arize of the following quarter section (s), section (s), Township (s) and Range the NW 1/4 of Section 12, Township 20 South, Range 22 East, Gila Salt River Mining District.	(s) NE 1/4 of the SW	/ 1/4, and	d SE 1/4	4 of
The locality of this claim with reference to some natural object or perman	nent monument and	addition	al infor	mation
(if any) concerning its locality are as follows: 7842 feet south and 2983 f. Section 1, Township 20 South, Range 22 East, to the northeast corner of		ast con	ner of	
DATED AND POSTED on the ground this 15th day of 5th	20 <u>11</u> .			
LOCATOR (s) Liberty Star Uranium & AGENT. Metals Corp.	an Italian			
5610 E. Sutler Ln. 17.7	& D.W			



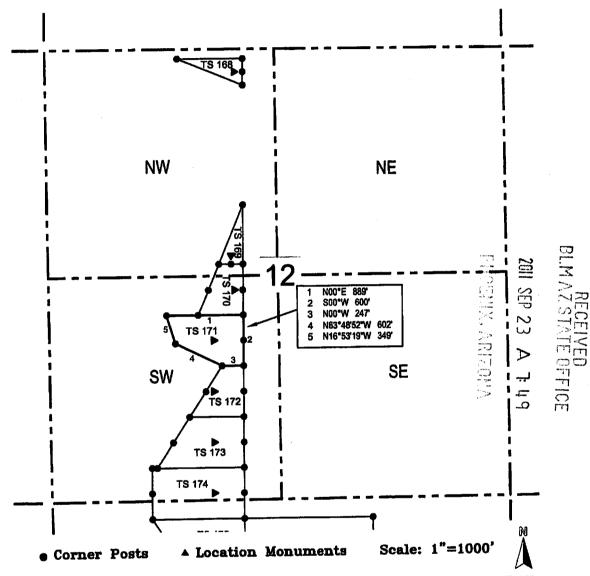
- The above map depicts the TS 170 Lode Claim, which is located in the NE 1/4
 of the SW 1/4 and SE 1/4 of the NE 1/4 of Section 12, Township 20 South,
 Range 22 East, Gila and Salt River Base and Meridian, Cochise County,
 Arizona, Tombstone Mining District.
- 2. The type of corner and location monuments used are wood 2"x2"x48" posts and metal tags with location information written thereon.
- The bearings and distances in degrees and feet between claim corners are as depicted on the above map.

When recorded return to:

Liberty Star Uranium & Metals Corp. attn: James Briscoe

attn: James Briscoe 5610 E. Sutler Ln. Tucson, AZ 85712

LOCATION NOTICE FOR LODE MINING CLAIM		*******	C
NOTICE IS HEREBY GIVEN that theTS 171		3	
lode mining claim has been located		SEP SEP	N
by Liberty Star Uranium & Metals Corp. whose current mailing		EP 23	3
address is _5610 E. Sutler Ln.		REZ	H
Tucson, AZ 85712		<u> </u>	윾
The general course of this claim iseast / west	and it is situated in _	Cochise ©	R
County, Arizona. This claim is approx. 889 feet in length and approx.	rox. 600 feet in wid	ith. This claim	runs
from the location monument on which this location notice is posted app	proximately300	feet in a	
easterly direction to the east end line and 498 feet in	a westerly direction	on to the	
west end line. This claim is marked by six monuments, one at end line of the claim. The location monument on which this notice is posted is situated within South , Range _22 East, Gila Salt River Base and Meridian, Aris of the following quarter section (s), section (s), Township (s) and Range	Section 12, To some and this claim erection NE 1/4 of the SW	rownship 20 ncompasses po	- ortions
Township 20 South, Range 22 East, Gila Salt River Base and Meridian, Ariz	ona, Tombstone Mining	District.	
The locality of this claim with reference to some natural object or perma	anent monument and	additional infor	mation
(if any) concerning its locality are as follows: 8441 feet south and 2983 Section 1, Township 20 South, Range 22 East, to the northeast corner of		east corner of	
DATED AND POSTED on the ground this 1st day of Seste	Noca, 2011.		
LOCATOR (s) Liberty Star Uranium & AGENT: Sam	Brown		
Metals Corp. 5610 E. Sutler Ln.	2:50 p.m.		
Tueson, AZ 85712	10.20 him		

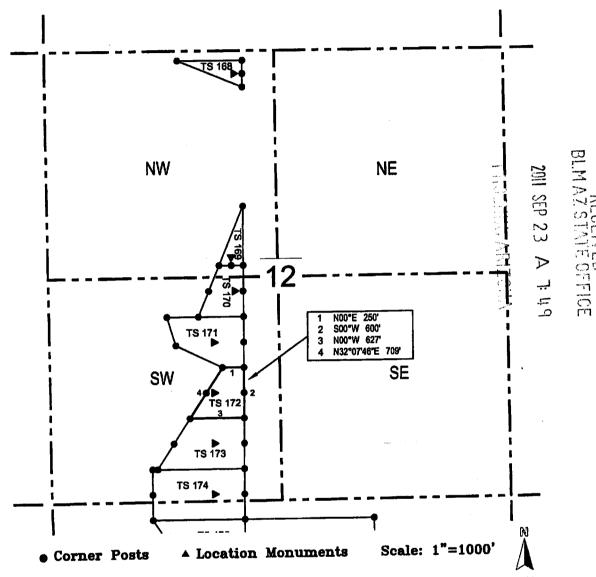


- The above map depicts the TS 171 Lode Claim, which is located in the NE 1/4
 of the SW 1/4 of Section 12, Township 20 South, Range 22 East, Gila and
 Salt River Base and Meridian, Cochise County, Arizona, Tombstone Mining
 District.
- The type of corner and location monuments used are wood 2"x2"x48" posts and metal tags with location information written thereon.
- 3. The bearings and distances in degrees and feet between claim corners are as depicted on the above map.

When recorded return to: Liberty Star Uranium & Metals Corp. attn: James Briscoe

5610 E. Sutler Ln. Tucson, AZ 85712

LOCATION NOTICE FOR LODE MINING CLAIM				
		and ordering To all	20	<u>CO</u>
NOTICE IS HEREBY GIVEN that theTS 172		Ö	minutes and	7
lode mining claim has been located			SEP	175
by Liberty Star Uranium & Metals Corp. whose current mailing		OENIX, ARIZ	23	THE STATE OF THE S
address is5610 E. Sutler Ln.		2	\triangleright	TTI
Tucson, AZ 85712		0		9
The general course of this claim iseast / west	and it is situated in _	Cochi	se ⁻⁰	E
County, Arizona. This claim is <u>approx. 627</u> feet in length and <u>approx. 627</u>	orox. 600 feet in wid	dth. This	claim	runs
from the location monument on which this location notice is posted appli	roximately 300	_ feet in	а	
easterly direction to the east end line and 139 feet in a	westerly direction	on to the)	
west end line. This claim is marked by six monuments, one at	each corner and one	at the c	enter o	of each
end line of the claim.				
The location monument on which this notice is posted is situated within	Section 12, T	ownship	20	_
South , Range 22 East , Gila Salt River Base and Meridian, Ariz	ona and this claim er	ncompa	sses po	ortions
of the following quarter section (s), section (s), Township (s) and Range Section 12, Township 20 South, Range 22 East, Gila Salt River Base and Mer	(s) SE 1/4 and NE 1/ridian, Arizona, Tombs	4 of the stone Min	SW 1/4 ing Dist	of trict.
The locality of this claim with reference to some natural object or perman	nent monument and	addition	al infor	mation
(if any) concerning its locality are as follows: 9041 feet south and 2983 f	eet west of the north	east corn	er of	
Section 1, Township 20 South, Range 22 East, to the northeast corner of				
DATED AND POSTED on the ground this 15t day of 500	mber 2011.			
LOCATOR (s) Liberty Star Uranium & AGENT: and S	pulcos de			
Metals Corp.	11. 2 1			
5610 E. Sutler Ln.	1.00 b.m.			
Tucson, AZ 85712	1			



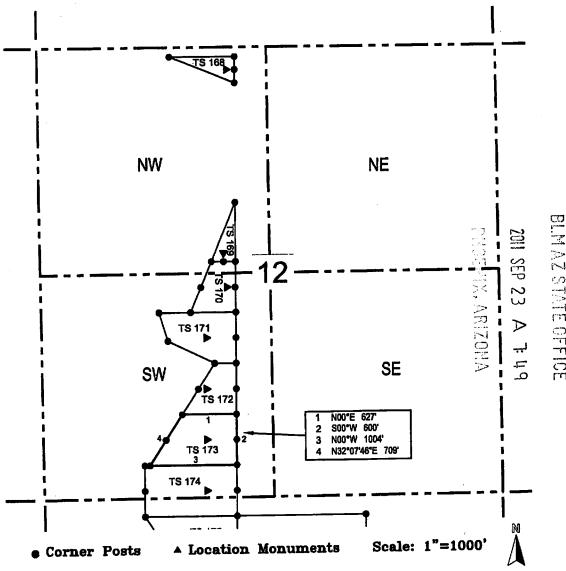
- The above map depicts the TS 172 Lode Claim, which is located in the SE 1/4
 and NE 1/4 of the SW 1/4 of Section 12, Township 20 South, Range 22 East,
 Gila and Salt River Base and Meridian, Cochise County, Arizona, Tombstone
 Mining District.
- 2. The type of corner and location monuments used are wood 2"x2"x48" posts and metal tags with location information written thereon.
- The bearings and distances in degrees and feet between claim comers are as depicted on the above map.

When recorded return to:

Liberty Star Uranium & Metals Corp.

attn: James Briscoe 5610 E. Sutler Ln. Tucson, AZ 85712

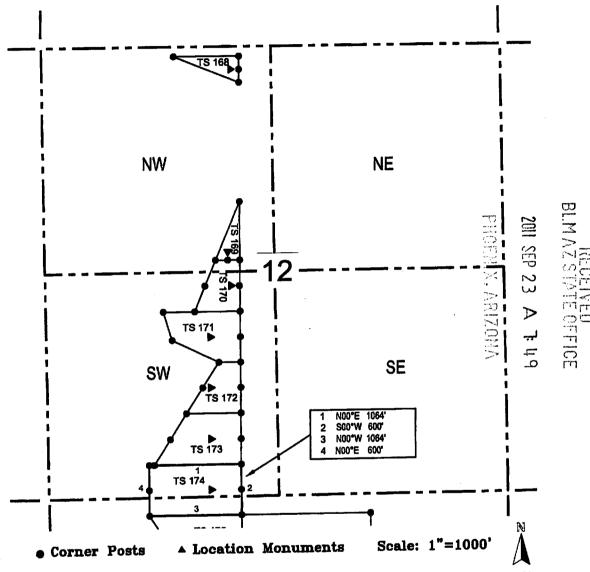
LOCATION NOTICE FOR LODE MINING CLAIM			0
NOTICE IS HEREBY GIVEN that theTS 173		2	E M
lode mining claim has been located		E SEP	YZ S
by Liberty Star Uranium & Metals Corp. whose current mailing		23	N CE
address is _ 5610 E. Sutler Ln.		2 >	TEO
Tucson, AZ 85712		7 -	7
The general course of this claim iseast / west	and it is situated in _	Cochise	R
County, Arizona. This claim is <u>approx. 1004</u> feet in length and <u>app</u>	rox. 600 feet in wi	dth. This claim	runs
from the location monument on which this location notice is posted app	roximately 300	feet in a	
easterly direction to the east end line and 515 feet in	a westerly directi	ion to the	
west end line. This claim is marked by six monuments, one at	each corner and one	at the center	of each
end line of the claim.			
The location monument on which this notice is posted is situated within	Section12,	Township 20	_
South , Range 22 East , Gila Salt River Base and Meridian, Ariz	ona and this claim e	ncompasses r	ortions
of the following quarter section (s), section (s), Township (s) and Range Section 12, Township 20 South, Range 22 East, Gila Salt River Base and Me	e (s) SE 1/4 and SW 1	/4 of the SW 1/-	4 of
The locality of this claim with reference to some natural object or perma	nent monument and	additional info	rmation
(if any) concerning its locality are as follows: 9641 feet south and 2983 (Section 1, Township 20 South, Range 22 East, to the northeast corner of		east corner of	
DATED AND POSTED on the ground this 15th day of September 15th	wer , 8011.		
LOCATOR (s) Liberty Star Uranium & AGENT:	antid		
Metals Corp. 5610 E. Sutler Ln.	1:11 p.m.		
Tueson AZ 85712			



- The above map depicts the TS 173 Lode Claim, which is located in the SE 1/4 and SW 1/4 of the SW 1/4 of Section 12, Township 20 South, Range 22 East, Gila and Salt River Base and Meridian, Cochise County, Arizona, Tombstone Mining District.
- 2. The type of corner and location monuments used are wood 2"x2"x48" posts and metal tags with location information written thereon.
- 3. The bearings and distances in degrees and feet between claim corners are as depicted on the above map.

When recorded return to:
Liberty Star Uranium & Metals Corp.
attn: James Briscoe
5610 E. Sutler Ln.
Tucson, AZ 85712

LOCATION NOTICE FOR LODE MINING CLAIM			
NOTICE IS HEREBY GIVEN that theTS 174		2	
lode mining claim has been located			
by _Liberty Star Uranium & Metals Corp whose current mailing		SEP	78
address is 5610 E. Sutler Ln.		OII SEP 23 A	STAT
Tucson, AZ 85712			9
The general course of this claim iseast / west	and it is situated in _	© Cochise⊏	7
County, Arizona. This claim is1064 feet in length and	600 feet in wid	dth. This claim	ı runs
from the location monument on which this location notice is posted app	proximately300	_ feet in a	
easterly direction to the east end line and 764 feet in			
west end line. This claim is marked by six monuments, one at end line of the claim. The location monument on which this notice is posted is situated within South, Range 22 East, Gila Salt River Base and Meridian, Arizof the following quarter section (s), section (s), Township (s) and Range Section 12, and NW 1/4 and NE 1/4 of the NW 1/4 of Section 13, Township Base and Meridian, Arizona, Tombstone Mining District.	n Section 12, To sect	Township 20 ncompasses p	oortions
The locality of this claim with reference to some natural object or perma	anent monument and	additional info	rmation
(if any) concerning its locality are as follows: 10241 feet south and 2983 Section 1, Township 20 South, Range 22 East, to the northeast corner of		heast corner o	f
DATED AND POSTED on the ground this 154 day of September 1	Mber 3011.		
LOCATOR (s) Liberty Star Uranium & AGENT: OM	Mangid		
Metals Corp. 5610 E. Sutler Ln. Tucson, AZ 85712	1:23 p.m.		

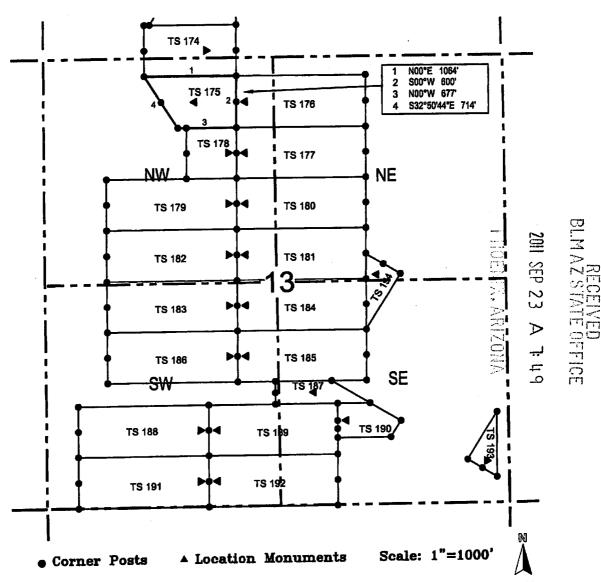


- The above map depicts the TS 174 Lode Claim, which is located in the SE 1/4 and SW 1/4 of the SW 1/4 of Section 12, and NW 1/4 and NE 1/4 of the NW 1/4 of Section 13, Township 20 South, Range 22 East, Gila and Salt River Base and Meridian, Cochise County, Arizona, Tombstone Mining District.
- The type of corner and location monuments used are wood 2"x2"x48" posts and metal tags with location information written thereon.
- The bearings and distances in degrees and feet between claim corners are as depicted on the above map.

When recorded return to:
Liberty Star Uranium & Metals Corp.
attn: James Briscoe

5610 E. Sutler Ln. Tucson, AZ 85712

LOCATION NOTICE FOR LODE MINING CLAIM			
NOTICE IS HEREBY GIVEN that the TS 175			3 =
lode mining claim has been located			
by _Liberty Star Uranium & Metals Corp whose current mailing			111
address is 5610 E. Sutler Ln.		S. A.	
Tucson, AZ 85712		R P	
The general course of this claim iseast / west	and it is situated in	Cochis	
County, Arizona. This claim is <u>approx. 1064</u> feet in length and <u>ap</u>	prox. 600 feet in w	idth. This	claim runs
from the location monument on which this location notice is posted app	proximately768	feet in	a
easterly direction to the east end line and 103 feet in	a westerly direct	tion to the	
west end line. This claim is marked by six monuments, one at	each corner and on	e at the ce	enter of each
end line of the claim.			
The location monument on which this notice is posted is situated within	Section13,	Township	_20_
South , Range 22 East , Gila Salt River Base and Meridian, Ari	zona and this claim	encompas	ses portions
of the following quarter section (s), section (s), Township (s) and Range Section 13, Township 20 South, Range 22 East, Gila Salt River Base and Me	e (s) <u>NE 1/4 and NW</u> cridian, Arizona, Tomb	1/4 of the lastone Minis	NW 1/4 of ng District.
The locality of this claim with reference to some natural object or perma	anent monument and	l additiona	I information
(if any) concerning its locality are as follows: 10841 feet south and 2983		theast corr	ner of
Section 1, Township 20 South, Range 22 East, to the northeast corner of	of the claim.		
, ,			
DATED AND POSTED on the ground this 15t day of	tot 11		
LOCATOR (s) Liberty Star Uranium & AGENT: AGENT	rangel		
Metals Corp.			
5610 E. Sutler Ln. Tucson, AZ 85712	1:52 P.V	V,	

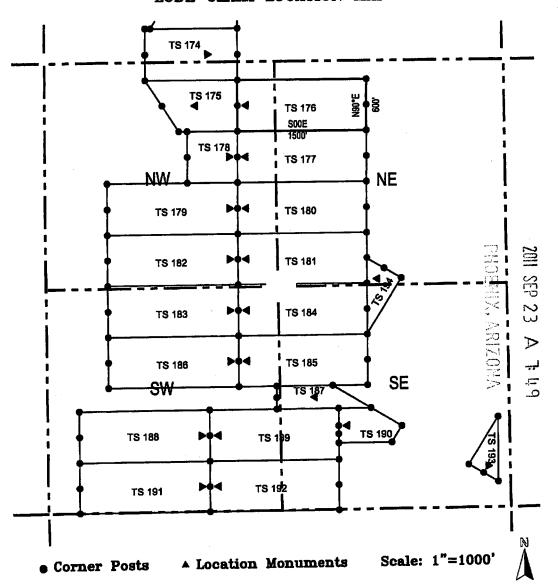


- The above map depicts the TS 175 Lode Claim, which is located in the NE 1/4 and NW 1/4 of the NW 1/4 of Section 13, Township 20 South, Range 22 East, Gila and Salt River Base and Meridian, Cochise County, Arizona, Tombstone Mining District.
- The type of comer and location monuments used are wood 2"x2"x48" posts and metal tags with location information written thereon.
- The bearings and distances in degrees and feet between claim corners are as depicted on the above map.

When recorded return to: Liberty Star Uranium & Metals Corp. attn: James Briscoe

5610 E. Sutler Ln. Tucson, AZ 85712

LOCATION NOTICE FOR LODE MINING CLAIM		CID
NOTICE IS HEREBY GIVEN that theTS 176		
lode mining claim has been located		A R
by Liberty Star Uranium & Metals Corp. whose current mailing	× 23	
address is5610 E. Sutler Ln.	20 0	Annual Marie
Tucson, AZ 85712	70	99
The general course of this claim iseast / west	and it is situated in <u>Cochis</u>	1 3
County, Arizona. This claim is1500 feet in length and60	feet in width. This	claim runs
from the location monument on which this location notice is posted appr	roximately1450 feet in	a
easterly direction to the east end line and 50 feet in a	westerly direction to the	
west end line. This claim is marked by six monuments, one at		enter of each
end line of the claim.		
The location monument on which this notice is posted is situated within	Section13, Township	
South , Range 22 East , Gila Salt River Base and Meridian, Ariz	ona and this claim encompas	ses portions
of the following quarter section (s), section (s), Township (s) and Range the NE 1/4 of Section 13, Township 20 South, Range 22 East, Gila Salt River Mining District.	e (s) NE 1/4 of the NW 1/4 and Base and Meridian, Arizona, To	NW 1/4 of mbstone
The locality of this claim with reference to some natural object or perma	nent monument and additiona	I information
(if any) concerning its locality are as follows: 10841 feet south and 1483 Section 1, Township 20 South, Range 22 East, to the northeast corner of		ner of
DATED AND POSTED on the ground this 15th day of Septem	Sec. 2011.	contains
LOCATOR (s) Liberty Star Uranium & AGEN4:	andra	
Metals Corp. 5610 E. Sutler Ln.	2:02	
Tucson, AZ 85712	p.m.	



- The above map depicts the TS 176 Lode Claim, which is located in the NE 1/4
 of the NW 1/4 and NW 1/4 of the NE 1/4 of Section 13, Township 20 South,
 Range 22 East, Gila and Salt River Base and Meridian, Cochise County,
 Arizona, Tombstone Mining District.
- The type of corner and location monuments used are wood 2"x2"x48" posts and metal tags with location information written thereon.
- The bearings and distances in degrees and feet between claim corners are as depicted on the above map.

DEPARTMENT OF INTERIOR BUREAU OF LAND MANAGEMENT

RUN DATE:

09/28/2011 Page 1 of 1

Input Parameters for Geographic Report with Land

System Id = CR

Admin State = AZ

Geo State = AZ

Casetype Begins With

Case Disp Txt = AUTHORIZED, CANCELLED, EXPIRED, PENDING, REJECTED, RELINQUISHED, WITHDRAWN

Mer Twp Rng =

Section =

Mtrs = 14 0200S 0220E 013, 14 0200S 0220E 999

Commodity =

Commodity Txt =

Pending Org =

Pend Org Decode =

Total Rows Returned:

3

RUN TIME: 08:32 AM

Adm State: AZ

UNITED STATES DEPARTMENT OF INTERIOR
BUREAU OF LAND MANAGEMENT
GEOGRAPHIC REPORT WITH LAND
Sorted by Serial Number

RUN DATE:

09/28/2011 Page 1 of 1

Serial Number:

AZA 002053

Total Case Acres:

1.180

Casetype Case Disp

14 0200S 0220E

Sect

Sur Typ Sur Num Suff

<u>Subdivision</u>

Act Pend

282103

AUTHORIZED

013 FF

1 PART E2NE;

Serial Number:

Casetype

AZA 024791

14

Total Case Acres:

1.000

Case Disp

0200S 0220E

Sect

Sur Typ Sur Num Suff

<u>Subdivision</u>

Act Pend

380913 EXPIRED

013 ALIQ

SWSWNE;

LOTS

4;

TOWNSHIP 20 SOUTH RANGE 22 EAST OF THE GILA AND SALT RIVER MERIDIAN, ARIZONA

COCHISE COUNTY 2 39.57 2 39.89 PHX 086526 5 39.77 PHX 058765 10 33.40 5 32.62 MS 791 MS 3221 14.29 A 23282 10 22.26 A 683 R/W 11 17.53 (9 0.005 Cort 02-04 1224418 0/C All Min NON SCALE in chains

STATUS OF PUBLIC DOMAIN LAND AND MINERAL TITLES

MTP SUPPL SECS 1,2,11,12

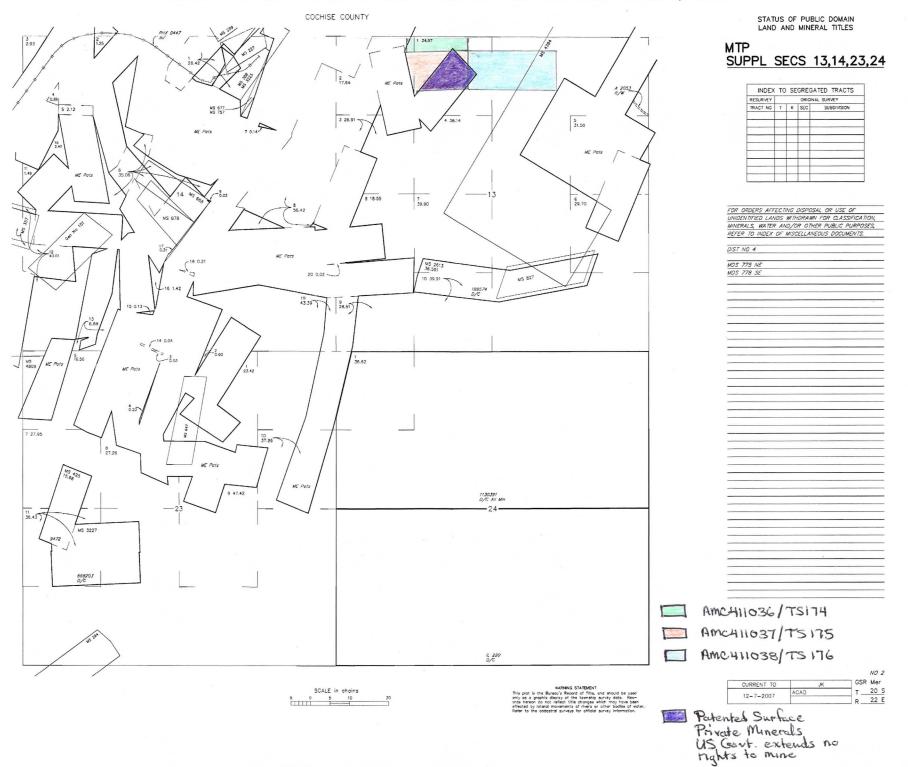
RESURVEY	ORIGINAL SURVEY							
TRACT NO	T	R	SEC	SUBDIVISION				
	-	-						
		_	-					

FOR ORDERS AFFECTING DISPOSAL OR USE OF
UNIDENTIFIED LANDS WITHDRAWN FOR CLASSIFICATION,
MINERALS, WATER AND/OR OTHER PUBLIC PURPOSES,
REFER TO INDEX OF MISCELLANEOUS DOCUMENTS.
The state of the s
DIST NO 4
557 110 1
MDS 775 NE
MD3 773 NE
A 20675 R/W 33'
A 20073 R/W 33
Sec 11 : Lots 3, 4

NO 1

CURRENT TO	JK	GSR Mer
12-7-2007	ACAD	T 20 S
12-7-2007		R 22 E

TOWNSHIP 20 SOUTH RANGE 22 EAST OF THE GILA AND SALT RIVER MERIDIAN, ARIZONA



TOWNSHIP 20 SOUTH RANGE 22 EAST OF THE GILA AND SALT RIVER MERIDIAN, ARIZONA

3 39.70 2 39.50 1 39.30 P1 100-696 Well San Pedro Riparion NCA NOE 4 39.26 3 39.40 2 39.52 1 39.66 4 39.85 3 39.71 2 39.57 1 39.43 SEE SUPPLEMENTAL PLAT SEE SUPPLEMENTAL PLAT NO 1 17262 0/C 6 40.12 2 7 40.31 18.01 5X 5 IL 205 SX 5 1 40.42 IL 205 SEE SUPPLEMENTAL PLAT 2 40.45 SEE SUPPLEMENTAL PLAT 3 29.72 11 12 3 40.49 4 40.52 2 36.76 1 40.59 SEE SUPPLEMENTAL PLAT SEE SUPPLEMENTAL PLAT 2 40.70 SEE SUPPLEMENTAL PLAT SEE SUPPLEMENTAL PLAT 18 15 14 13 3 40.80 4 40.91 IL 202 SEE SUPPLEMENTAL PLAT SEE SUPPLEMENTAL PLAT NO 2 2 40.75 3 40.61 22 23 24 PHX 086526 3 39.99 4 15.08 5 38.01 4 40.47 10787 1 40.41 MS 424 (Lot 130) 2 23.20 2 40.44 3 40.46 4 40.49 IL 150 32 33 34 35 36 4 40.06 2 39.06 1 18.00 1113213 D/C All Min 56 2/14/1912

COCHISE COUNTY

STATUS OF PUBLIC DOMAIN LAND AND MINERAL TITLES

RESURVEY	ORIGINAL SURVEY							
TRACT NO	T	R	SEC	SUBDIVISION				
	_	-						
			-					
		-						

	RDERS AFFECTING DISPOSAL OR USE OF
UNIDEN	TIFIED LANDS WITHDRAWN FOR CLASSIFICATION,
MINERA	ALS, WATER AND/OR OTHER PUBLIC PURPOSES,
	TO INDEX OF MISCELLANEOUS DOCUMENTS.
DIST N	0 4
MDS 7	75 NE
7	75 NW
7.	77 SW
	78 SE
A 206	75 R/W 33'
Sec	10 : SE1/4SW1/4, SW1/4SE1/4
	11 : Lots 3, 4
Sec	15 : Lots 2, 3, NE1/4NW1/4
Sec	20 : SE1/4NE1/4, SE1/4
Sec	21 : NW1/4
Sec	29 : E1/2NW1/4, SW1/4NW1/4
A 307	93 R/W 10'
Sec	15 : Lots 3, 4, 9
onsign-ou-	

SCALE in chains 10 5 0 10 20 30 60

MARNING STATEMENT
This plot is the Bureau's Record of Title, and should be used only on a graphic display of the township survey date. Records heren of not reflect title changes which may have been stiffected by interest movements of rivers or other bodies of water, adder to the contents surveys information or surveys information.

CURRENT TO JK GSR Mer

12-7-2007 ACAD T 20 S

R 22 E

Last revised: 12/10/2007

TOWNSHIP 20 SOUTH RANGE 22 EAST OF THE GILA & SALT RIVER MERIDIAN, ARIZONA

SURDIVISION												Acres	Kind of Entry or Purpose	Serial Number or Order Number								
Cs	1	VE 1	/4		N۱	V 1/4	4 SW 1/4				SE 1/4				Lots	Other Description						
_	NE N	W S	SW S	SE I	E NV	SW	SE	NE	NW S	SW	SE	NE I	NW	SW	SE	For orders affecti	ng disposal or use of unidentified l	ands withdrawn for cla	assification, minerals, water, and/or other	er public purposes, and Inc	dian treaties, ref	er to Index to Miscellaneous Documents
															X			40.00				
												Х	X	Х	Х			160.00				
			x				Х									1-3	17S 31E;	198.50	X	5	5/13/1940	
1						X	Х	Х	Х							3, 4		238.66				
1			1	Х	13			Х			Х	Х	Х			6, 7		280.43				
1	Х	X :	X :	Х	x		Х	Х	THE V		Х		Х	Х	Х	1-4	11S 19E;	603.00	-	202	7/16/1940	
1			x :	Х								T				1, 2	7S 13E;	159.18		204	7/29/1940	
1						Х	Х	Х	X	Х	Х			\neg		3, 4		319.54				
1	Х	х		T														80.00				
1			1					Х	х	Х	Х		Х	\neg	T	2	11S 12E;	236.76		205	8/7/1940	
1	1		1	Х									Х		1	5, 6	21S 22E;	139.71		206	8/22/1940	
1			x		x	X	Х	Х	X	Х	Х			X	х	1-5		573.41				
1		1	\top	1			200					x	1	\neg	1		19S 21E;	40.00F	ATENT/SX	1110257	1/24/1941	4
1	х	x i	x i	х	1			х			Х	x	х	Х	x	3-7		589.42				
1		1	+		+								1				ALL;	640.00	-			
1			+	1	+							\dashv		\dashv			ALL;		ATENT / SX	1113213	2/24/1942	OTHER TPS: 21S 22E, 22S 7E, 22S 23E, 22S 24E, 20S 18E;
1	X		X :	х	+	T						\dashv	1	\dashv	1		11S 29E;	120.00		215	9/22/1942	
1		1	+		1			Х	Х	Х	х	Х	х	Х	х		7S 15E;	320.00		220	4/4/1945	9
1	x	x	X I	X	x	X	Х					+				1			ATENT/SX	1130391	11/16/1950	OTHER TPS: 20S 23E, 6S 13E, 18S 8E, 16S 10E;
1		+											7	1						1		
†	1	+	+		18							+	1	\forall			MS 4384:	74.127F	ATENT / ME	1168930	2/20/1957	20S 23E;
1		1												\exists			DEFICIENCY;		BASE	248	8/29/1958	5N 13W;
																5	PART MS 457, MS 223, MS 284, MS 539, MS 232; PART TOMBSTONE TOWNSITE;	57.20				4S 23W;
		1			18												PART MS 317 ET AL;	57.55	BASE	277	1/5/1961	
											1						MS 336;	18.11	BASE	279	1/11/1961	5N 14E;
1							133										S2SWNWSE;	5.00	ELUP	AR-030999	9/20/1961	TO EXPIRE 9/19/1966; EXT; EXPIRED 9/19/1971;
																	E2SESW;	20.00F	ATENT / R&PP	1224416	12/8/1961	REF CERT 02-4, 1/29/1965; NOT OPEN TO ME; SUBJECT TO MINERAL LEASING ACT; (AR-030538);
																	ALL;	640.00L	EASE / OG	AR-032026	9/28/1962	EFF 10/1/1962; TERM 10/1/1963; SUBJ TO APLN 10/21/1963;
					92											12		9.92F	ATENT / R&PP	02-63-0038	9/30/1962	REF CERT 02-5, 1/29/1965; NOT OPEN TO ME; SUBJECT TO MINERAL LEASING ACT; (AR-031359);